

— BUREAU OF — RECLAMATION

# Yakima Project Fish Passage Program: Past, Present, Future

Patrick Monk, Fish Biologist, Yakima Field Office Justin Jacob, Civil Engineer, Wakish PLLC



# **YFO Fish Program**


- O&M major fish passage facilities in the basin-largest program in USBR
- Ensure Reclamation has "properly functioning fish passage facilities"
- Studies to evaluate fish survival at projects
- Coordination of System Operations Advisory Committee (SOAC) and environmental flow releases

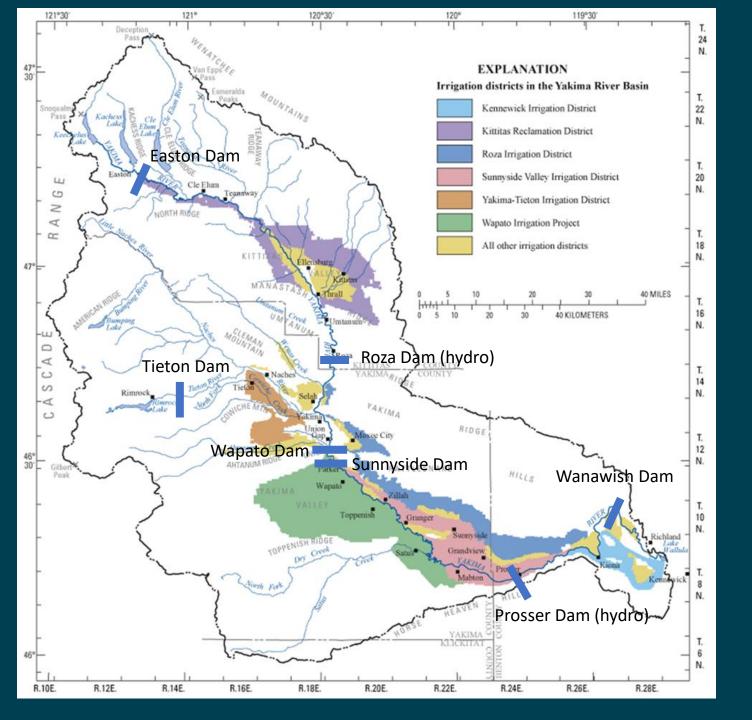


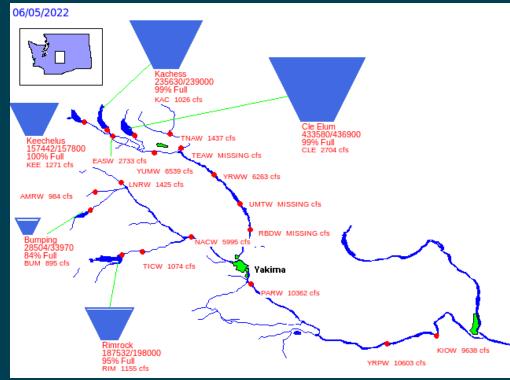


# Background

- Basin area is over 6,100 sq. miles
- 3.4 million acre-ft annual runoff, 2.3 maf annual irrigation demand, 1.1 maf reservoir storage
- 460,000 acres irrigated agriculture, April-October, roughly half of the acreage is senior water rights, half junior
- Over allocation in drought years leads to pro-rationed water supplies
- Annual precipitation ranges from 160" in Cascade Mtns to 9" in east












## Background


- Yakama Nation Treaty of 1855: to avoid war tribes ceded territory to U.S. in exchange for certain rights
- >600,000 salmon estimated to return to Yakima River
- Irrigation from Yakima River for crop production started as early as 1860's
- Washington Statehood 1889








- By 1905 all of the Yakima River low flow had been appropriated and diverted for irrigation
- Petition for Federal management of water storage and distribution system: reservoirs constructed 1910-1930's
- Salmon and steelhead runs were decimated (11,000 fish by 1920)
- WA Fish Screening Statute in 1905 for "streams with state fish hatcheries" (expanded 1949 to include all salmon bearing streams)












Picture of 57 fish caught June 16, 1929, out of the Wapa to Ditches. Two steelhead and 10 salmon caught out of lateral A and 45 salmon caught out of upper lateral 371.



Three steelhead and 101 salmon caught June 19,1929, out of lower lateral 371. Wapato Ditch.

#### E.L. Brannon, 1929: Yakima Screen Report



Three cutthroat, 2 steelhead and 55 young salmon taken Sept. 30,1929, between the last tunnel and dam No. 1, with hook and line out of the Tieton ditch above Tieton City.




Charlie Cobb on Congdon Screen, Circa 1928

Cobb invented the first rotary drum fish screen in use in the Yakima Valley in 1926. The screen on the Congdon Canal was refurbished and operational until the 1990's. 50 cfs, 3000 acres.




- In 1930 WA Dept F&G directed chief engineer Milo C. Bell to simplify the design, Bell developed chain and sprocket drive system
- First of the WDFW screens were installed in Yakima Basin in 1936
- Mitchell Act funded screens in 1940's





Federal diversion dam fish screens were constructed during this period by Bureau of Fisheries:

Tieton – 1934 Sunnyside – 1935 Easton – 1935 Wapato – 1939 Prosser – 1940 Roza - 1941





#### 1979 Yakima River Basin Water Enhancement Project Act Phase 1

- Upgrades were made over the decades to original screen and fish ladders
- Additional upgrades needed to meet modern screening and passage criteria
- 15 year, \$100 million Phase 1 Fish Passage project funded via BPA Fish and Wildlife program and Reclamation appropriations



Vertical baffle fishway constructed during 1955 by the Bureau of Reclamation at Prosser Dam.

# Current and Upcoming Activities

- Smolt survival studies-cooperative research
- Roza Dam Screens and Roller Gate Re-regulation
- Sunnyside Fish Guidance structure: boom and gate
- Easton Dam PIT tag detection and passage review
- Wapato Dam
- Prosser Dam initial stages

JUVENILE SALMONID PIT-TAG STUDIES AT PROSSER DAM AND THE CHANDLER CANAL FISH COLLECTION FACILITY, YAKIMA RIVER, 1991 AND 1992

> Benjamin P. Sandford and

by

Thomas E. Ruehle

Final Report of Research

Funded by

Department of Energy Bonneville Power Administration Division of Fish and Wildlife Contract DE-AI79-90BP07099 Project 90-75

and

Coastal Zone and Estuarine Studies Division Northwest Fisheries Science Center National Marine Fisheries Service National Oceanic and Atmospheric Administration 2725 Montlake Boulevard East Seattle, Washington 98112-2097

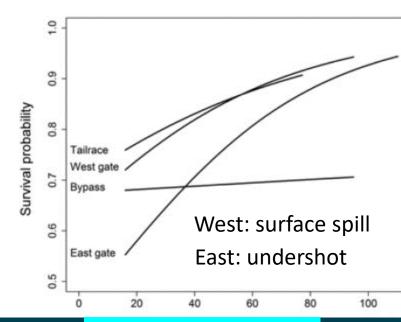
January 1996





R.W. Perry et al. 2016. Dam operations affect route-specific passage and survival of juvenile chinook salmon at a main-stem diversion dam. River Res. and Applications. DOI: 10.1002/rra.3059

Below: West gate in fixed configuration passed **60-870** cfs at a depth of about 1.6 ft.




#### Flow below Roza in CMS




To the right: the reprogrammed West gate passes approx. **60-2800** cfs at a water depth greater than 3 ft.





















Easton Dam Juvenile Bypass PIT tag antenna installation PTAGIS Site Code: ESD









### **Screen Effectiveness**

Sunnyside Canal	Taggiı
	Species
	Yearling
	Juvenile
	Subyea
	salmon

#### **Tagging Summary**

	-			A Statication	ALL ALL	Windhay And
Species				2018	2019	2020
Yearling	Chir	nook salr	non	429	590	347
Juvenile	Ste	elhead		313	350	376
Subyear salmon	ling	Chinook		344	393	495
			Total =	1,086	1,333	1,218

#### Monitoring sites located downstream of fish screens:

- Roza Dam: 2012 2014
- Wapato Dam: 2018 2020
- Sunnyside Dam: 2018 2020
- Prosser Dam: 2018 2020

ZUSGS

- Wanawish Dam: 2018 2020
- 0 tagged fish detected downstream of screens
- All sites downstream of screens removed for 2021 study





## WAPATO DIVERSION DIAt Meadworks Design

#### Concepts

Adapted from 5/24/2023 Presentation

Yakima Basin Science & Management

**Conference** 

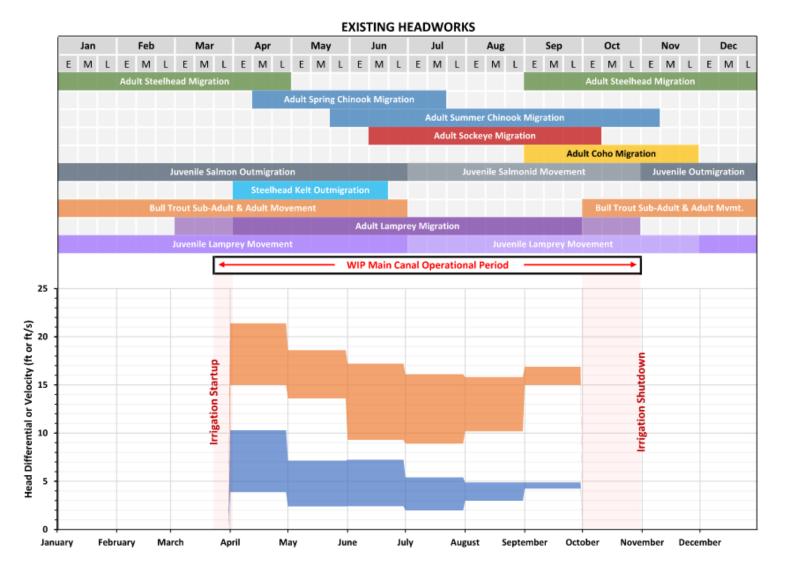






#### EXISTING HEADWORKS HYDRAULICS

- Head Differential: 2 to 10 ft
- Headworks Gate Velocity<sup>1</sup>: 9 to 21 ft/s



<sup>1</sup>Assuming all gates are open the same amount



Head Differential Velocity

## HEADWORKS DESIGN CONSIDERATIONS

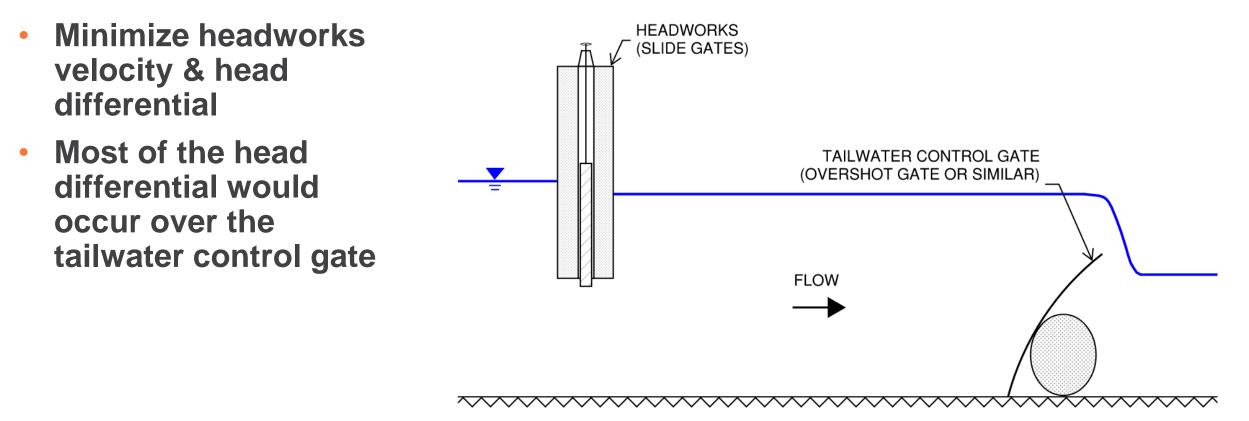
#### If In-River Screens are not Feasible

- Trash rack
- Dam crest gate (between trash rack and ladder, ~65ft wide)
- Access bridge over trash rack and west dam (non-public use)
- Increased headworks gate capacity (from six 6.5'x6.5' to five 10'x10')
- Increased railroad bridge span with raised low chord
- Tailwater control gate (downstream from headworks)






#### HEADWORKS REPLACEMENT HYDRAULIC CONCEPT





#### HEADWORKS REPLACEMENT HYDRAULICS – CASE STUDY

Hydraulic Parameter	Existing	Replacement Option				
nyuraulic Parameter	Headworks	Option A	Option B	Option C		
River Flow Upstream	4,317 - 7,771 cfs					
Main Canal Flow	1,382 - 1,374 cfs					
Head Differential	3.8 - 5.0 ft	1.9 - 3.2 ft	2.1 - 3.4 ft	0.5 - 1.2 ft		
Headworks Velocity	12 - 14 ft/s	8 - 10 ft/s	9 - 10 ft/s	5 - 6 ft/s		
Headworks Survival Rate	85%	-	-	-		





# Conclusions

- Diversions screened in 1930's, designs have evolved over time.
- Recent smolt survival studies studies have identified mortality factors diversion dams.
- In response, Roza Dam fish screen project will start winter 2024-25 and (hopefully!) be completed by March 2026 (\$20 million). Roller gate reregulation will be evaluated.
- Sunnyside Dam fish guidance boom and gate project implemented in 2021-22 currently under evaluation.



## Conclusions

- Prosser Dam stakeholder team formed with Reclamation project management and Yakama Nation Fisheries leading
- Easton Dam review in next few years
- Wapato Dam redesign underway
- Most major Yakima Basin diversion dams improved passage in next 10 years??





# Acknowledgements

- John Easterbrooks (WDFW retired)
- Yakama Nation Fisheries and BPA
- YFO Fish Operations Crew
- Sunnyside Valley Irrigation
  District
- Kittitas Reclamation District
- Roza Irrigation District

- Kennewick Irrigation District
- Integrated Plan stakeholders
- Toby Kock and staff, USGS
- Salmon Recovery Funding Board
- NOAA Fisheries, Sean Gross and Jeff Brown
- WDFW, Perry Harvester
- Walt Larrick, Joel Hubble
- Mark Johnston, Yakama Nation

