

# Yakima Basin Science & Management Conference 2019













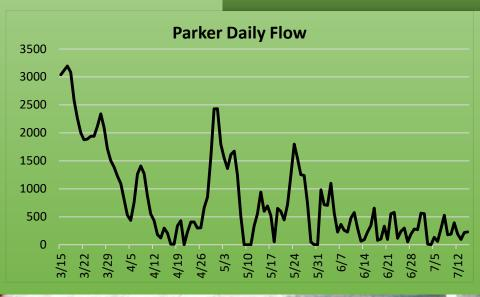









#### We've Come A Long Way Folks!

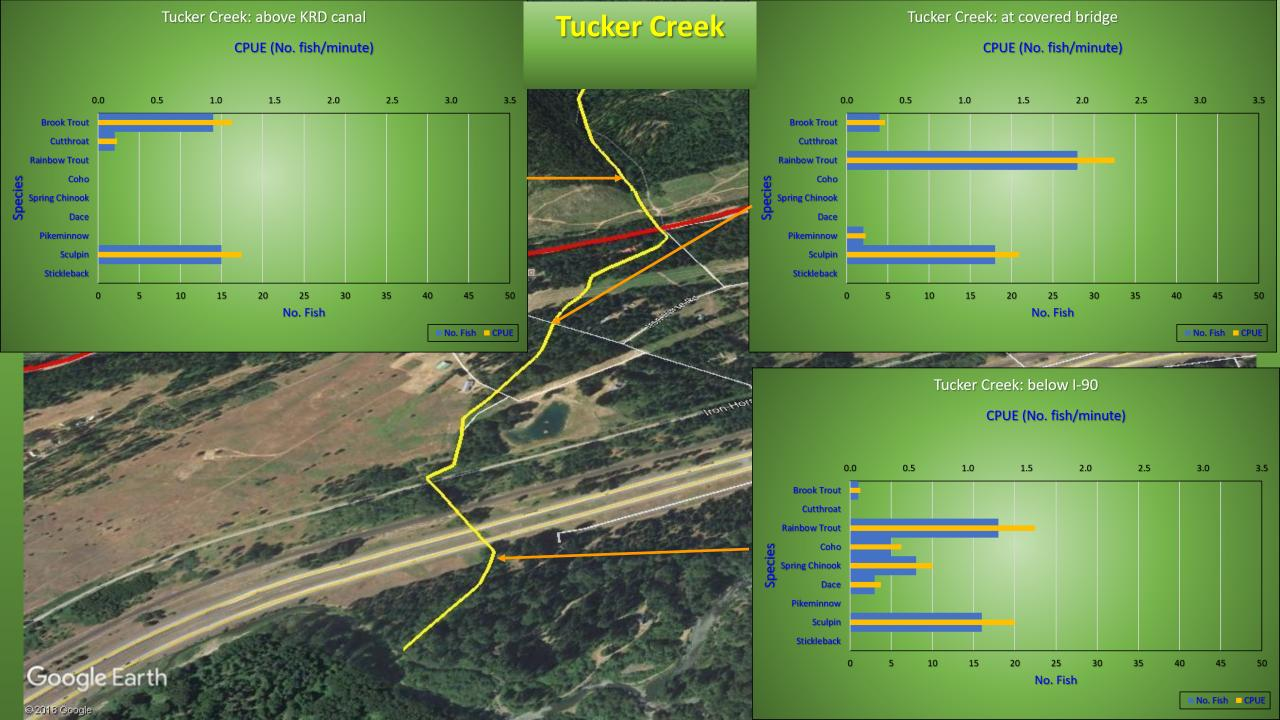


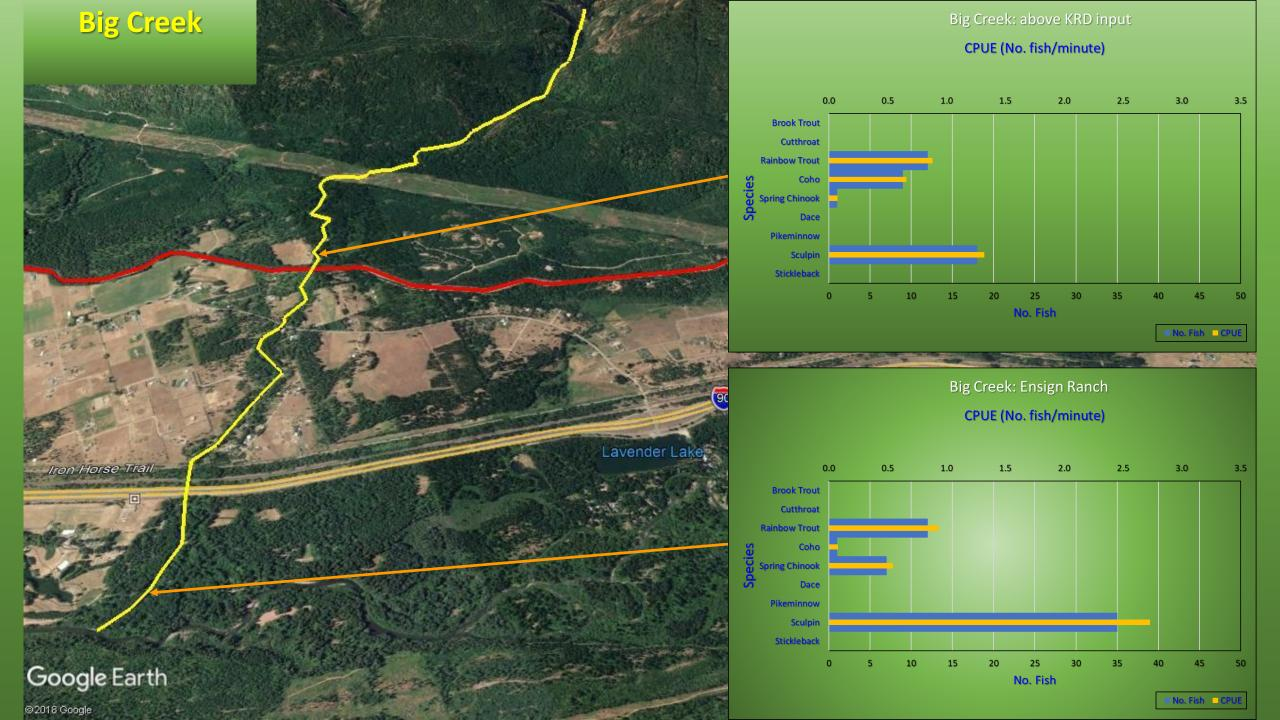
28 days
<200 cfs
&
8 days
<10 cfs

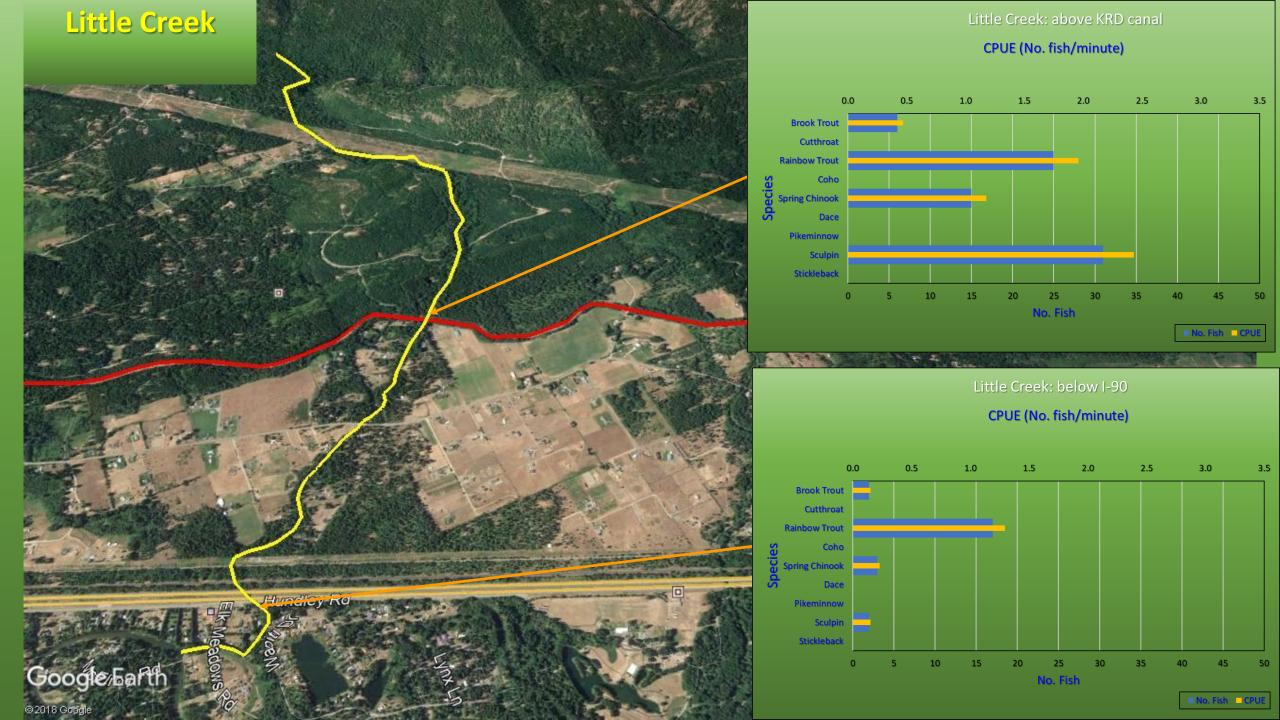


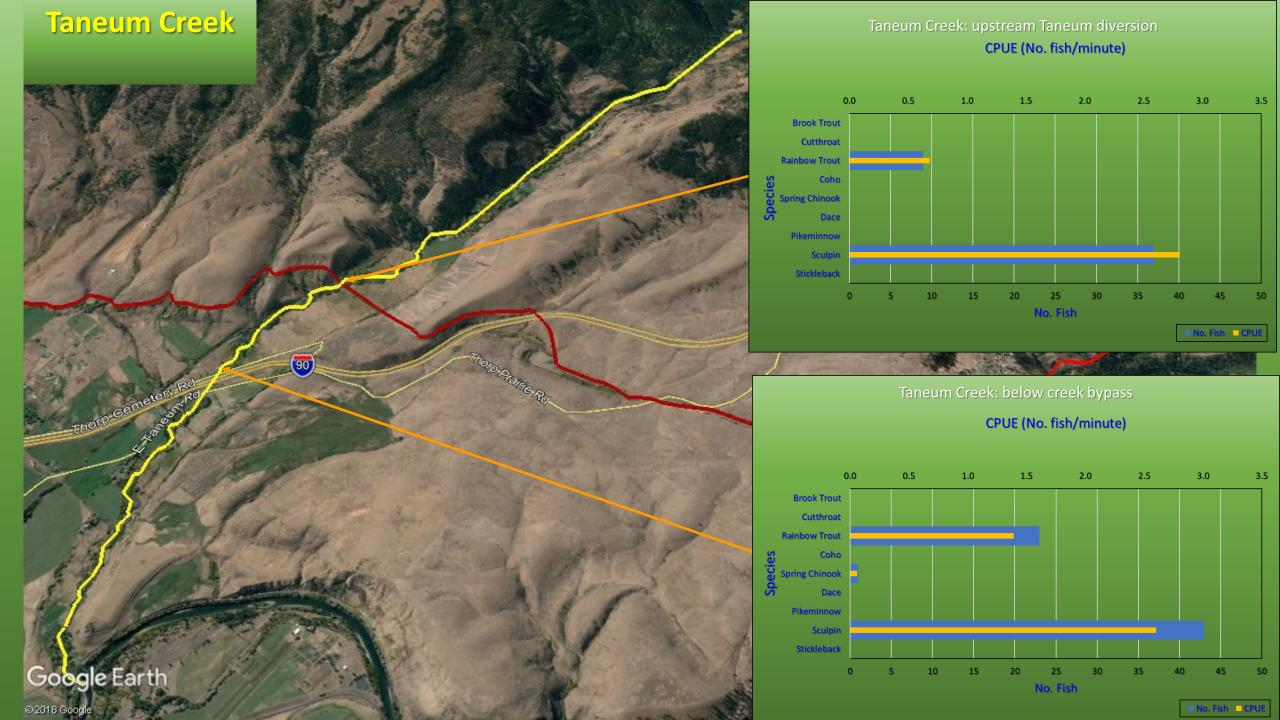


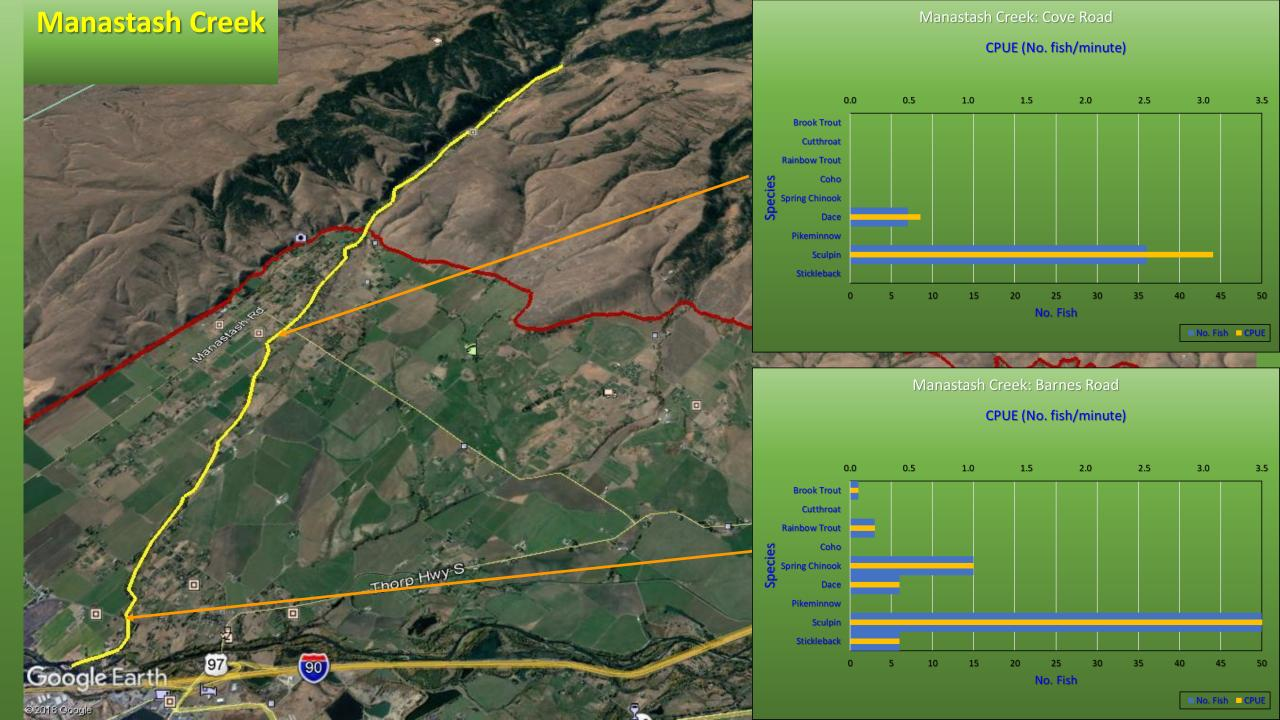


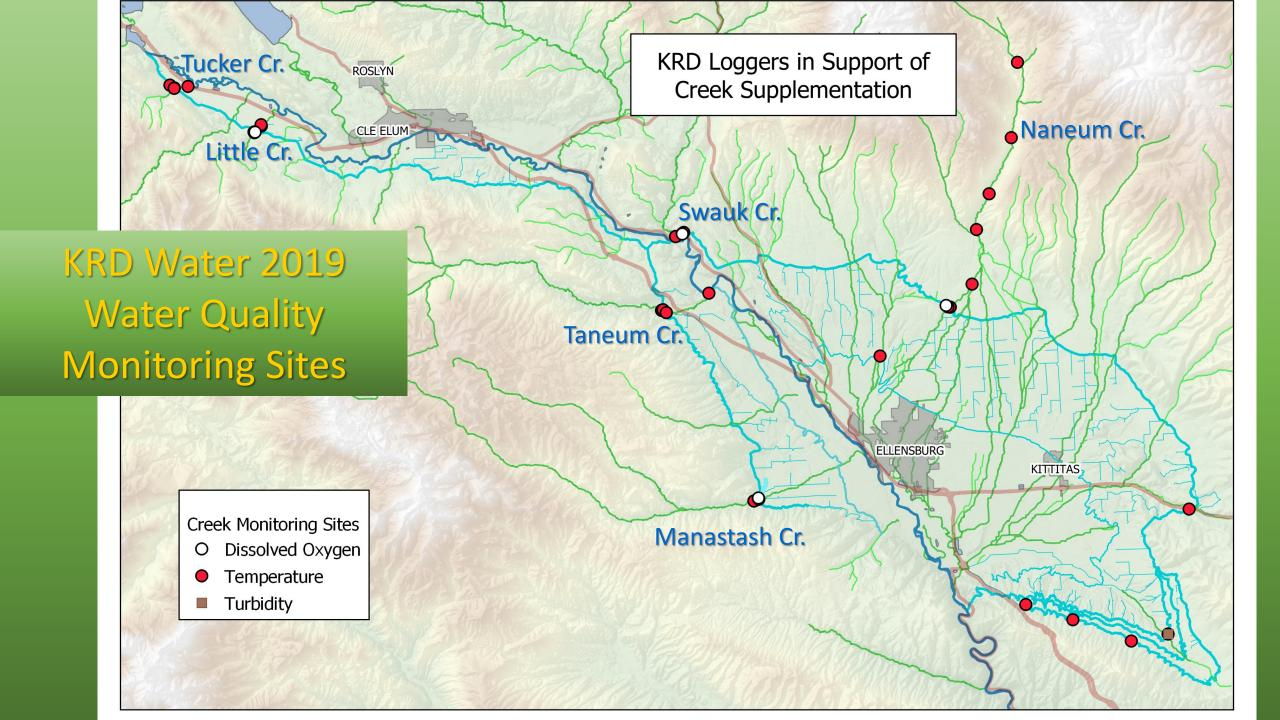




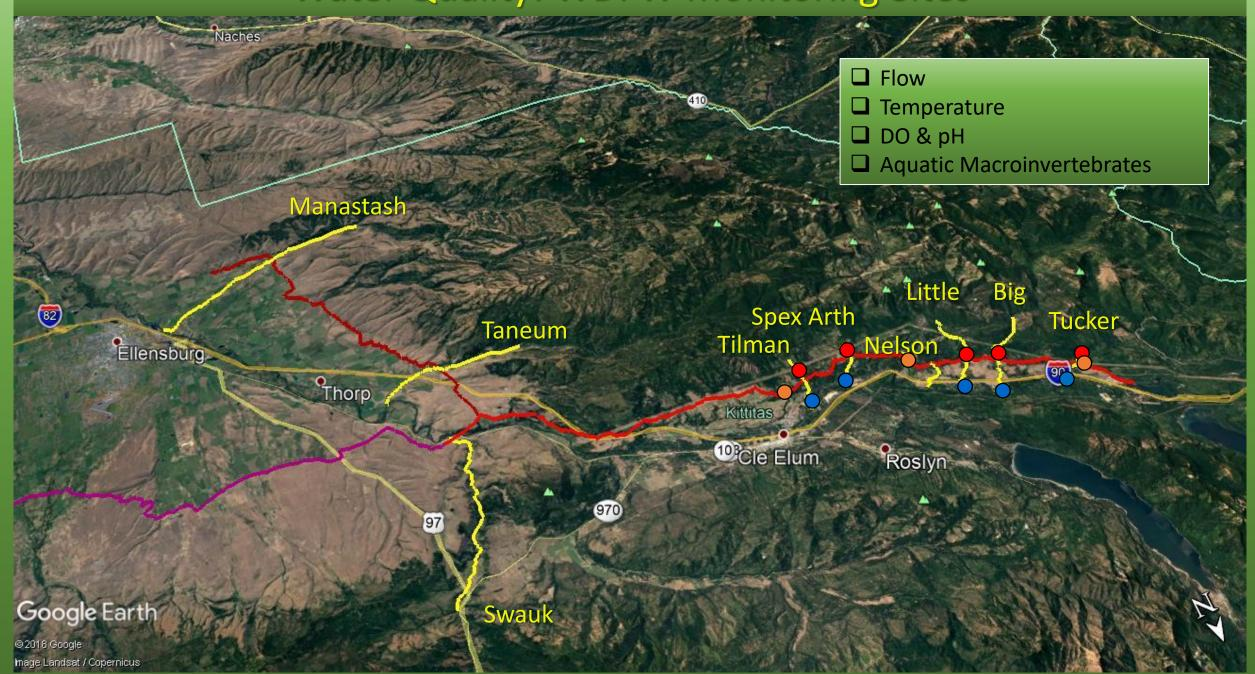




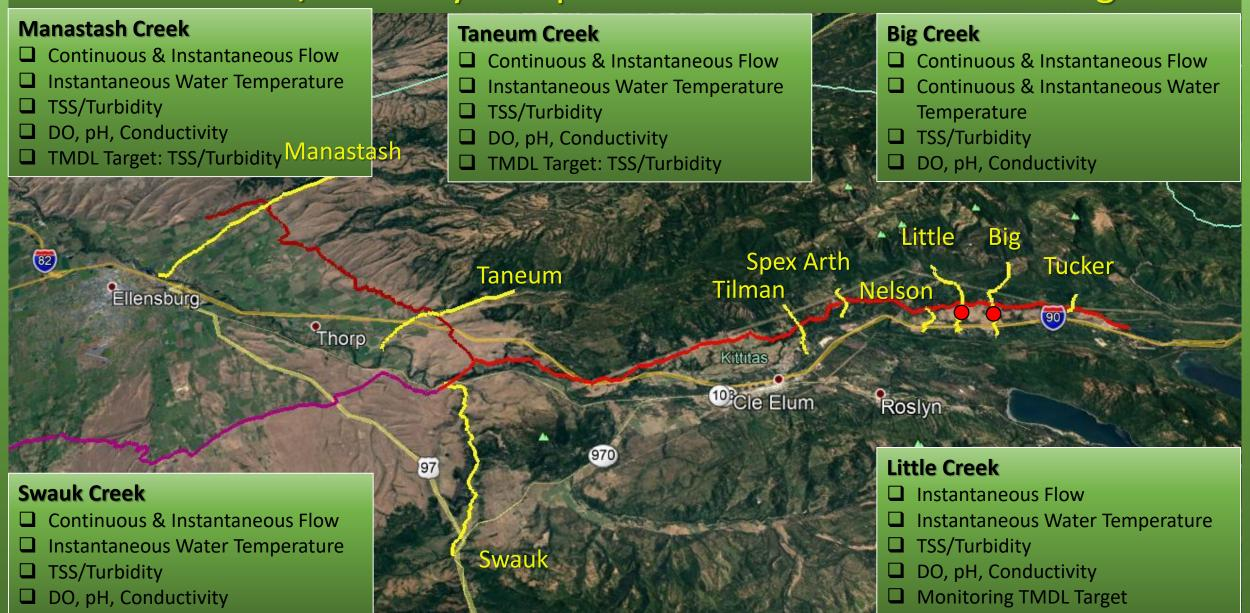




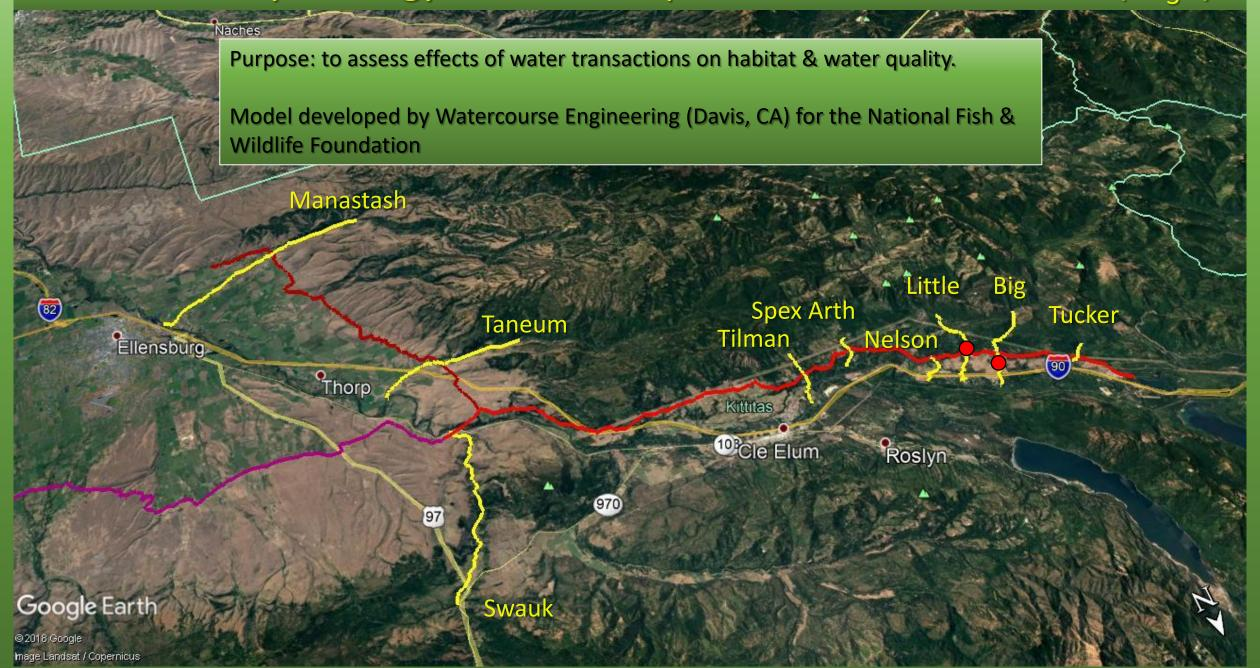
#### Water Quality: WDFW Monitoring Sites

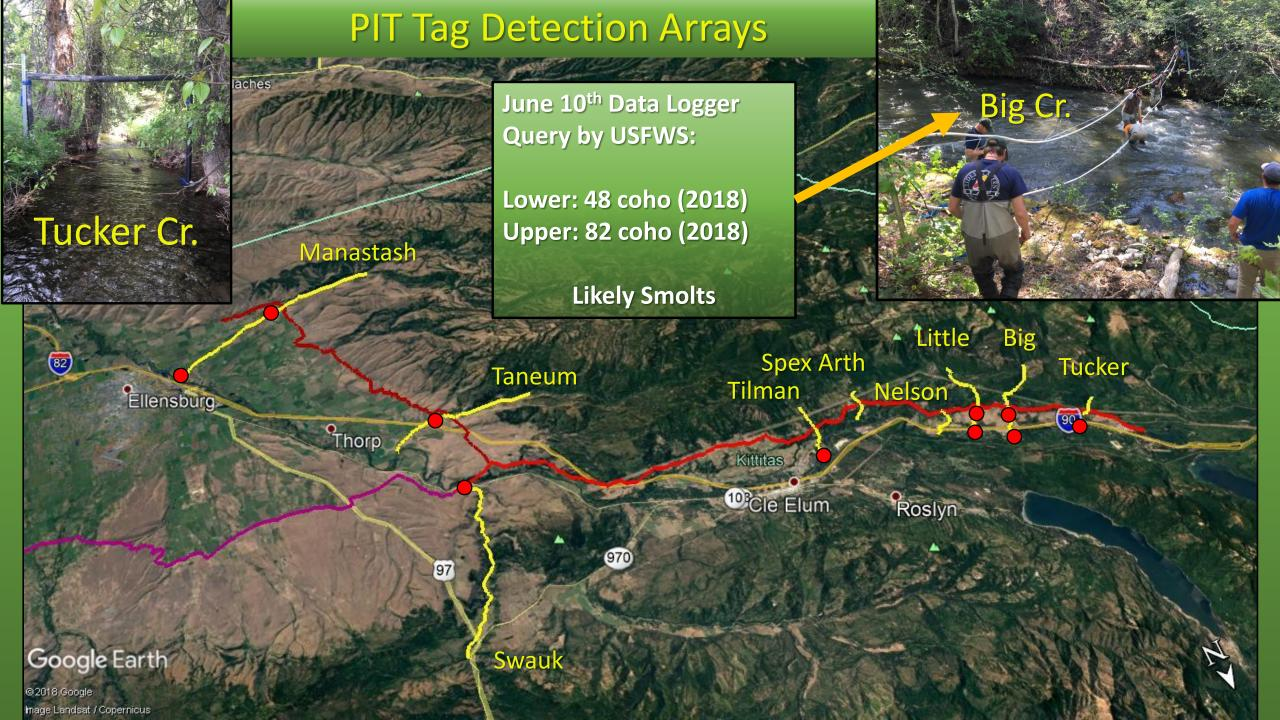


# Water Quality: Ecology's Upper Yakima River Basin Sediment/Turbidity & Aquatic Life Parameter Monitoring

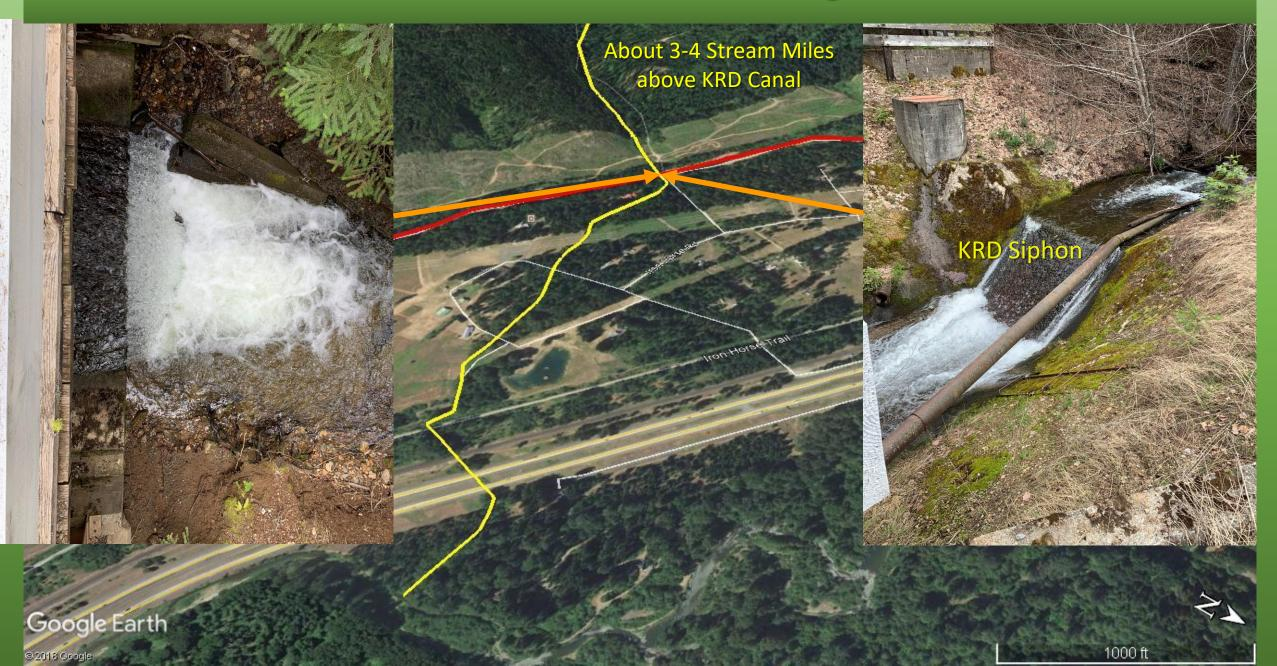


#### Water Quality: Ecology's Water Temperature Transaction Tool (W<sub>3</sub>T)





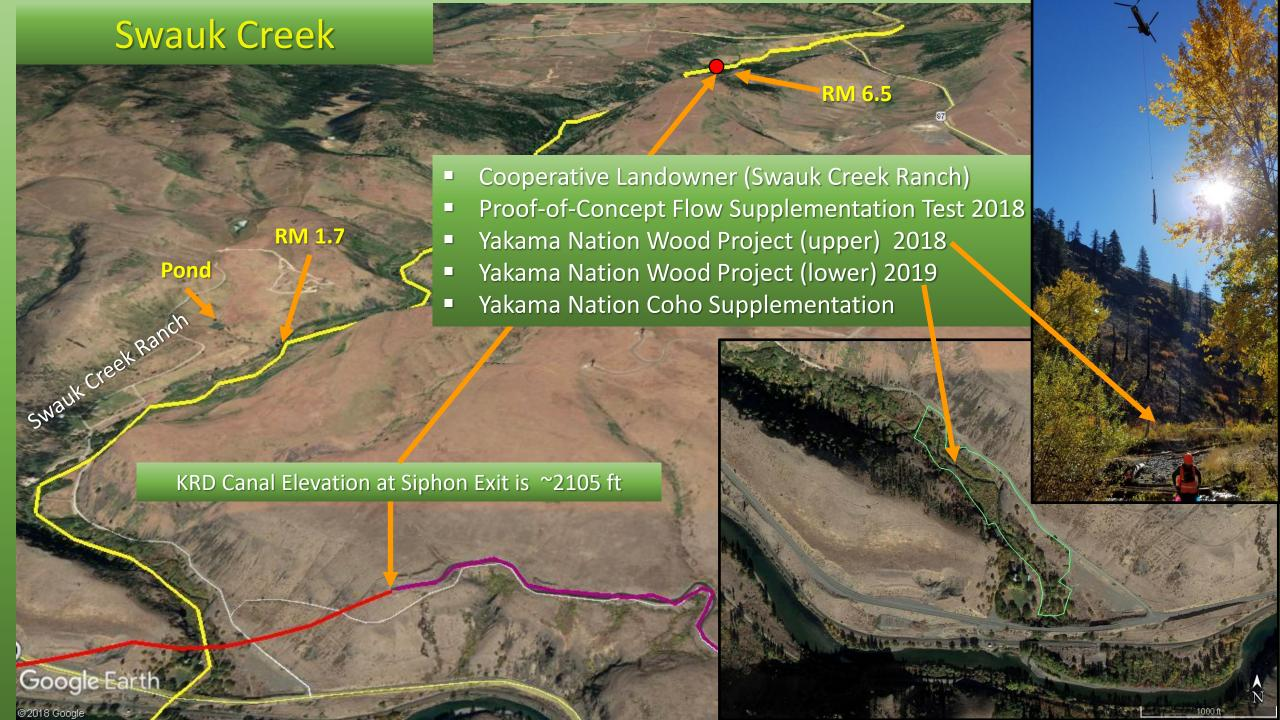
### Tucker Creek Fish Passage





#### Yakama Nation, Coho Master Plan
























### Water Quality & Fish Monitoring





**INTEGRATION** 

#### Fish



