

What is the Yakima Tributary Access & Habitat Program?

Created as a result of multiple requests from private landowners and water users for assistance to address fish screen and fish passage issues in the Upper Yakima River tributaries

"Y-TAP"

Who is YTAHP?

- Kittitas County Conservation District
- Kittitas County Water Purveyors
- North Yakima Conservation District
- Ahtanum Irrigation District
- Department of Fish & Wildlife
- South Central Resource Conservation L Development
- Yakama Nation

How is YTAHP Funded?

- Bonneville Power Administration (~\$3.9 million since FY02)
- Salmon Recovery Funding Board (six grants totaling \$870,000 since 2002)
- Conservation Commission Professional Engineering Services Grant (~\$20,000 per year since 2003)
- Conveyance Infrastructure funds from the State and Local Improvement Account – Referendum 38 (two grants for \$360,200)
- Landowner contributions (cash and in-kind)

YTAHP in Kittitas County

Important tool for KCCD!

- Voluntary Incentive Based Programs
- Provides support for technical and financial assistance to private landowners
- Holistic approach to landowner assistance
- Complements other Available Programs

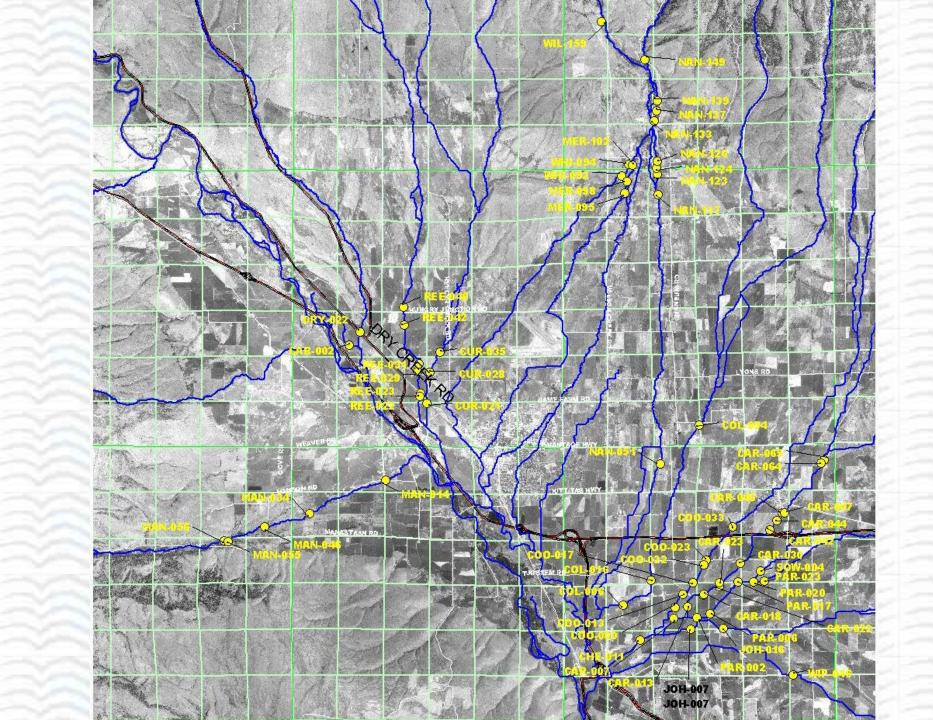
(e.g. Water Meter, Irrigation Efficiencies, Environmental Quality Incentives Program)

YTAHP Stream Assessments

- Build on current data in order to assess level of need
- Utilized SSHEAR assessment protocol
 - Trained by WDFW Staff
- Basis for priority determinations
- Provide a better understanding of each tributary

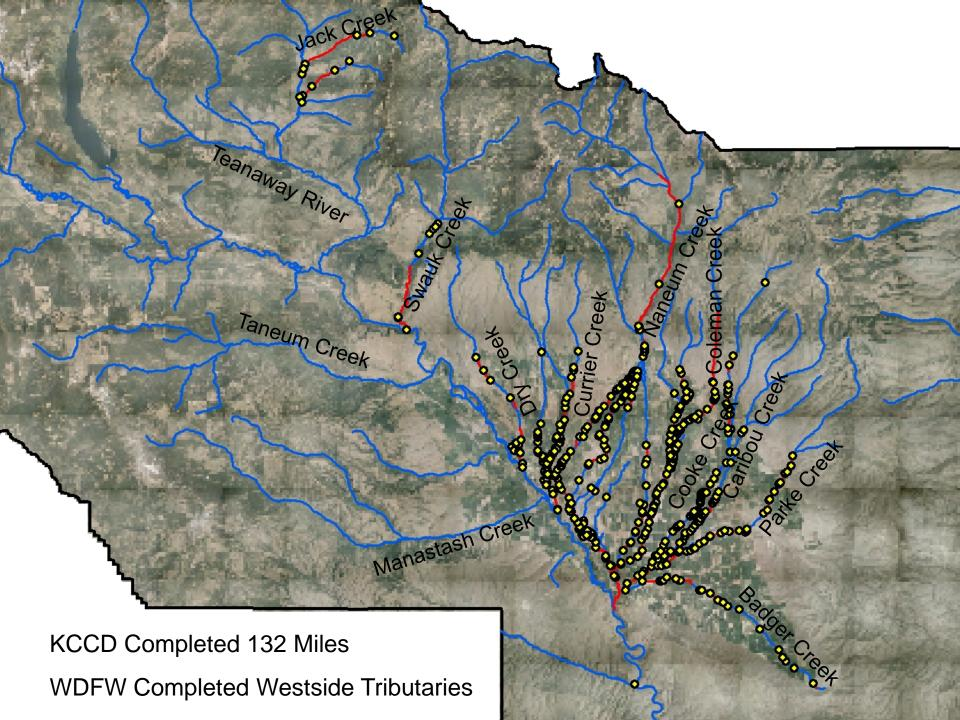
KCCD

8/8/2000










Early Action Projects

- Dry Creek and Cabin Creek
- Coleman Creek
- Wilson Creek



Dry Creek and Cabin Creek Project

- Barrier Removal
- Point of Diversion Consolidation
- Conversion from Flood to Sprinkler Irrigation

Funded By:
YTAHP

SRF Board Grant
EQIP




One Landowner

Coleman Creek

- Barrier Removal
- Barrier installation at terminus of canal
- Fish Screen
- In-stream Habitat Improvement
- Stream bank stabilization and planting

Funded by:
YTAHP
SRF Board



Three Landowners and Bull Canal

Lower Wilson Creek

- Two Barriers removed
- One pump station install with approved screen
- Rill and Flood irrigation converted to 3 center pivots
- Riparian Plantings
- Livestock Fencing
- Livestock Crossings

Funded by:

Irrigation Efficiencies

EQIP

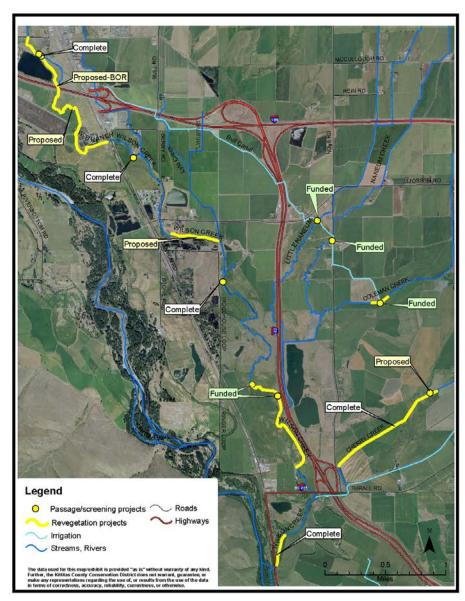
SRF Board



Two Landowners
Kittitas County Conservation District
Yakama Nation
Natural Resources Conservation Service

Tributary Teams & Priority Setting

- Preliminary Priority
 Designations
- Tributary Teams
 - Start with landowners and water users
 - Use Stream Assessment Data
 - Share Information about any and all issues (ESA, Clean Water Act, etc.) and funding sources.
 - Create a plan. . . . implement the plan



Current or Pending Projects

- Fogarty Ditch/Sorenson Creek (Diversions)
- Lower Reecer Creek (Diversions)
- Lower Currier Creek (Diversions)
- Lower Wilson Creek.
 - Planting
 - In-stream habitat
- Cherry Creek Diversion
- Caribou Creek Diversions
- Lyle Creek Diversion
- Swauk Creek Pumps
- Jack Creek Culvert
- Indian Creek Culvert



YTAHP Successes

- Contract with CWU for cultural resource evaluation and monitoring
- WDFW Assistance with Permit Process
- RCID Administrative Assistance
- Matching project funds (especially Irrigation Efficiencies and EQIP)
- Cooperative relationships with groups and agencies

YTAHP Challenges

- Water Rights
- Complex Irrigation System/Creek Interactions
- Coordinating with multiple agencies, groups and individuals
- Juggling multiple projects, funding sources
- Finding Adequate Funding for Projects

06/29/2004

Visit KCCD's Website for More Information

www.kccd.net

Anna Lael, District Manager 925-8585 ext. 4