



Upper Columbia Spring Chinook and Steelhead Acclimation Project 2018 Summary Report

Project Number: 2009-001-00

Report covers work performed under BPA contract #: 56662 REL 147 Report was completed under BPA contract #: 56662 REL 173

Report covers work performed from: February 2018 - January 2019

Authors: Rick Alford Corydon Kamphaus

Yakama Nation Fisheries Resource Management P.O. Box 151 Toppenish, Washington 98948

June 2019

""This report was funded by the Bonneville Power Administration (BPA), U.S. Department of Energy, as part of BPA's program to protect, mitigate, and enhance fish and wildlife affected by the development and operation of hydroelectric facilities on the Columbia River and its tributaries. The views in this report are the author's and do not necessarily represent the views of BPA."

Table of Contents

1.0 Background	5
1.1 Project History	5
2.0 Site Description	6
3.0 Methods	7
3.1 Acclimation	7
3.1.1. Source of Project Fish	7
3.1.2. Fish Transportation Procedures	7
3.1.3. Fish Condition, Growth, and Health Monitoring	8
3.1.4. Release	8
3.2 Survival Metrics	8
3.2.1. Juvenile Survival	8
3.2.1.1. Predation Mortality – Estimated Consumption Model	9
3.2.2. Adult Survival and Homing Fidelity	10
4.0 Results and Discussion	10
4.1 Acclimation	10
4.2 Survival Metrics	12
4.2.1. Juvenile Survival	12
4.2.2. Adult Survival and Homing Fidelity	14
5.0 Project Development	14
5.1 General	15
5.2 Powerline Acclimation Site	15
5.3 Trinity Acclimation Site	17
6.0 Conclusions	18
7.0 Acknowledgements	18
8.0 Literature Cited	19
Appendix A: Upper Methow Spring Chinook Acclimation Plan	20
Appendix B: Rock Island/Rocky Reach HCP-HC Chewuch Acclimation Facility SOA	44
Appendix C: Well HCP-HC Chewuch Acclimation Facility SOA	51
Appendix D: Proposed Powerline Site Designs; Photos	53

Appendix E:	Land Use Agreement for Powerline Access/Construction	57
Appendix F:	Proposed Trinity Site Design; Photos	64
Appendix G:	Wells/Rocky Reach HCP-HC Goat Wall Acclimation SOA	67
Appendix H:	PRCC-HSC Goat Wall Acclimation SOA	7(

List of Tables

Table 1. Acclimation details for the Goat Wall Pond, 2018	12
Table 2. Estimates of Detection Eff. & In-Pond Survival for the Goat Wall Pond, 2018	13
Table 3. Mean Travel Times for the Goat Wall Pond and Methow Fish Hatchery, 2018	13
List of Figures	
Figure 1. Emigration (numbers based on PIT tag detections) vs. flow at the Goat Wall Pond, 2018	11
Figure 2. Juvenile survival metrics for the Goat Wall site, 2018.	14

1.0 Background

The Upper Columbia Salmon and Steelhead Acclimation (UCSCSA) Project (herein known as the "Project") is designed to provide additional acclimation opportunities for existing spring Chinook and steelhead hatchery mitigation programs in the Wenatchee and Methow basins. The Project uses natural ponds for short term acclimation to improve efficacy of supplementation programs. Acclimation can improve the efficacy of supplementation programs by encouraging hatchery fish to return to available habitat where they may successfully spawn rather than returning to hatchery sites which often sees high densities of hatchery returns and reduced habitat quality.

The Tribal Restoration Plan (TRP) Wy-Kan-Ush-Mi Wa-Kish Wit (CRITFC 2014) is designed to 'put fish back in the rivers'. The TRP emphasizes strategies that rely on natural production and healthy river systems to restore anadromous fish production. For hatchery production programs this means releasing young salmon into areas where they can return as adults and help rebuild naturally spawning populations. The Project helps support the goals of the TRP.

Acclimation can support supplementation programs through returning adult spawners to suitable habitat and through improved homing fidelity. Habitat where hatchery fish spawn has been shown to affect the reproductive success of the spawning hatchery fish (Williamson et al 2010). Hatchery spring Chinook in the Wenatchee Basin have been shown to have reproductive success equal to natural origin spawners when spawning in areas of high quality habitat and low spawner densities (Ford et al. 2013).

1.1 Project History

The Project receives funding under the Columbia River Basin Fish Accords Memorandum of Agreement (MOA). The project began in 2009 with the first releases in 2010. To date, much of the efforts under the Project have been focused on identifying acclimation sites, obtaining necessary permitting, developing various site plans, and working with hatchery program operators and managers to reprogram a portion of production toward these sites.

Many of the acclimated releases done by this Project were intended to address questions identified by the local resource managers, such as:

- 1) How do hatchery smolts perform in natural ponds?
- 2) Is it possible to co-mingle more than one species?

- 3) Can the distribution of adult returns be affected by short term acclimation?
- 4) Does short term acclimation improve homing fidelity? And,
- 5) What is the appropriate number of fish to release from natural ponds based on the habitat capacity for adults?

This report documents the Project's spring Chinook acclimation activities in the Methow Basin between February 2018 and January 2019 and its continued project development efforts in both Wenatchee and Methow basins. There were no Project releases in the Wenatchee Basin in 2018; however, future releases are planned pending agreements between the Habitat Compensation Plan Hatchery Committees (HCP HCs). This report also provides data to help address project objectives 3, 4, and 5. Data collection is underway to answer question 3 and an approved study plan is in place to evaluate 4 and 5 (Appendix A). Adult returns and distribution, as provided through mitigation M&E requirements, will be provided in future progress reports.

2.0 Site Description

Yakama Nation (YN) staff acclimated BY2016 juvenile spring Chinook at Goat Wall Pond in the Methow Basin for short term rearing and release as part of the UCSCSA program in spring of 2018.

Goat Wall Pond is located on private property and resides within a disconnected side-channel (Cold Creek) to the Methow River at river kilometer (RKM) 112.5, approximately 4.3 RKM downstream of the confluence with the Lost River. Water to the acclimation area is supplied through a diversion on Gate Creek and through natural groundwater seepage. Use of the site requires installation of a barrier net to partition off a portion of the side-channel to keep acclimating hatchery juveniles separate from natural origin species, while maintaining unimpeded passage upstream and downstream for ESA listed species. The site encompasses 0.08 acres (30' x 110') and is approximately 9,500 cu ft., with the capacity to hold up to 30,000 fish at a release size of 16 fish per pound (fpp) with densities less than 0.06 lbs/cu ft/in, consistent with Integrated Hatchery Operations Team (IHOT) standards (IHOT 1995).

Prior to transfer, snorkel surveys confirmed the acclimation area was void of any fish species. The surveys were conducted in accordance with the program's Biological Opinion Terms and Conditions. A barrier net was installed subsequent to surveys. Shade covers were installed post-transfer to enhance the rearing environment and minimize stress. YN staff also installed

three, pass-through PIT tag detection systems, in series, within the side-channel outlet to record data for in-pond and migratory survival analyses. Details for this release location can be found on the PTAGIS website and can be viewed at:

https://www.ptagis.org/sites/interrogation-site-metadata?IntSiteCode=GWP

3.0 Methods

3.1 Acclimation

3.1.1 Source of Project Fish

Methow Composite stock, spring Chinook (BY2016) were obtained through the existing Douglas and Grant County Public Utility District's (PUDs) hatchery mitigation programs, and approved through Statement of Agreements (SOAs) between Rocky Reach and Wells HCP HCs, and Priest Rapids Coordinating Committee Hatchery Sub-Committee (PRCC HSC). The Rocky Reach HCP HC is comprised of representatives from Chelan County PUD, Washington Department of Fish and Wildlife (WDFW), U.S. Fish and Wildlife Service (USFWS), National Marine Fisheries Service (NMFS), Colville Confederated Tribes (CCT) and YN. Wells Dam HCP HC is comprised of representatives from Douglas County PUD, USFWS, NMFS, WDFW, CCT, and YN. The PRCC HSC is comprised of representatives from Grant County PUD, USFWS, NMFS, WDFW, CCT, YN, and Columbia River Inter-tribal Fish Commission (CRITFC). The juveniles were reared full-term at the Methow Fish Hatchery (FH) prior to transfer to the Goat Wall site.

3.1.2 Fish Transportation Procedures

Spring Chinook pre-smolts are transported from Methow FH in mid-March, or as soon as the acclimation site is ice free. Fish transport procedures include crowding and loading into distribution truck(s) via a fish pump. Water is tempered, if necessary, to within 5°C of the receiving waters just prior to ponding. Loading densities may range from 0.3 to 0.5 pounds of fish per gallon of water consistent with IHOT standards (IHOT 1995). Yakama Nation staff provided transportation to the acclimation pond.

3.1.3 Fish Condition, Growth, and Health Monitoring

Prior to acclimation site transportation, fish health examinations are conducted by the appropriate fish health staff associated with the rearing facility. Once in pond, fish are monitored daily by YN staff for signs of disease symptoms (lethargic behavior, skin coloration, visible lesions, caudal fungus, etc.) through feeding behavior observation and monitoring of daily mortality trends. Additionally, staff collected data from a random sample of approximately 100 fish on a weekly basis. Weekly sampling includes a general assessment of fish condition, visual assessment of smoltification (loss of parr marks, onset of silvery appearance, dorsal surface becomes blue in color, schooling behavior), and documenting growth rates and condition factors through individual lengths/weights.

3.1.4 Release

Spring Chinook smolts are released as close as possible to 15-18 fpp, approved target size for these species. Volitional release is initiated in mid-April, concurrent with other spring Chinook program releases (e.g., DCPUD's Methow FH). Onset of release occurs when >90% of the acclimated group display visual signs of smoltification, target size is reached, and favorable river conditions prevail (i.e., prior to projected increase in river levels).

3.2 Survival Metrics

3.2.1 Juvenile Survival

A total of 4,923 individuals were PIT tagged by YN staff at Methow FH on November 16, 2017. Subsequent to tagging operations, staff discovered a large group of individuals behind the containment screen within the raceway. Although majority were recovered, it was estimated that 449 tagged individuals escaped, based on detections at the facility's outlet and downstream detections locations prior to transfer. Confirmed escapee tags were uploaded to a separate tagging file and are not included in Goat Wall Pond survival analysis.

Tagged fish were used to measure various survival metrics;

- in-pond (inclusive of post tagging to transfer mortality as well as in-pond)
- release-to-McNary Dam
- tagging-to-McNary Dam

Because tagging occurred prior to transfer, tagging-to-McNary survival was inclusive of both in-

pond and downstream migratory survivals. Therefore, we view tagging-to-McNary the best overall gauge of juvenile survival and most appropriate for comparison between the acclimated and reference releases (e.g., on-station or direct plants).

In-pond survival was estimated by the following formula:

$$S_{ip} = \underline{(D_{outlet} / E_{detection})}$$

$$PIT_{total}$$

Where S_{ip} = in-pond survival, $\underline{D_{outlet}}$ = unique detections at the pond outlet, $\underline{E_{detection}}$ = estimated PIT detection efficiency at the outlet, and $\underline{PIT_{total}}$ = the total number of PIT tagged fish released into the pond.

We estimated the efficiency of the PIT tag arrays installed at the outlets with the following formula.

E _{detection} = <u># unique outlet detections that were also detected downstream</u>

Total number of downstream detections

By querying the PTAGIS database for downstream PIT tag detections for fish released from the facility, we are able to estimate efficiency of our antennas by determining the proportion of fish detected downstream that were also detected exiting the pond.

A Cormack-Jolly Seber (CJS) mark-recapture model was used with associated standard errors for both survival and detection probabilities for both tagging-McNary and release-McNary metrics (Columbia River DART). We use harmonic mean (vs arithmetic mean) for the computation of average travel time to better represent average travel rates for the above metrics.

3.2.1.1 Estimated Mortality-Predation Consumption Model

As standard practice of good fish health and husbandry, moribund and deceased juveniles were recovered daily until the release concluded to determine known mortality. We also assume predation loss occurs throughout the season and precludes from enumerating known mortalities. To estimate unobserved loss for sites not PIT tagged, we developed a predation consumption model for the Mid-Columbia Coho Reintroduction Program (MCCRP; Kamphaus et al. 2008, unpublished). Model inputs included YN staff daily documentation of predator presence; to include species, number, time of sighting, and duration throughout the rearing period. Assumptions for certain predators that demonstrated the ability to convert towards a nocturnal feeding pattern once hazing was initiated (i.e.-otters), presence remained until a site

was deemed empty through snorkel observations. Consumption rates were based both on previously-conducted studies/estimations based on predator size and feeding behavior relative to similar species (Beckel 1982, Stephenson et al. 2004). Daily documentation of predator abundance was used to estimate predation mortality using the following equation:

$$C_e = C_t * FPP * N_i * D_p$$

Ce= Estimated consumption for an individual predator

C_t= Consumption total per day (kg) for an individual predator

FPP= Fish per pound

N_i= Number of same species predators observed during time interval i

D_p= Duration of same species predators observed

At acclimation sites containing PIT tagged groups, modeled results were routinely compared with PIT tag in-pond loss. However, if data collected from PIT tag detections prove insufficient due to unforeseen events (e.g., equipment failure or loss, poor detection efficiency, etc.), or if a rearing group was not PIT tagged, results from the model may be combined with known mortality as an alternative method to estimate in-pond survival.

3.2.2 Adult Survival and Homing Fidelity

Data for analysis of smolt-to-adult survival rates (SARs) and spawner distribution/homing fidelity will be provided by Chelan PUD, as part of the Monitoring and Evaluation (M&E) component of their mitigation program.

4.0 Results and Discussion

4.1 Acclimation

Approximately 28,535 spring Chinook pre-smolts, at 25.7 fpp, were transferred by YN staff from Methow FH to Goat Wall Pond on March 15, 2018. Prior to transfer, a health examination was conducted by WDFW Fish Health on February 28 and deemed healthy. A growth sample of 200 individuals was conducted by YN staff on March 14.

Throughout acclimation, the group experienced low mortality and no behavioral issues were observed. A total of 120 known mortalities were removed throughout the rearing period, of which 58.0% (n = 69) occurred during ponding. Water temperature averaged 42.6° F, with a minimum of 40.3° F, and maximum of 45.1° F.

A total of 27,970 spring Chinook juveniles were successfully acclimated for a period of four weeks. A volitional release was initiated on the evening of April 18 and concurrent with a projected increase in river flows in order to optimize survival during out-migration (Figure 1). A pre-sample of 200 juveniles prior to release verified >90% of individuals displayed visual signs of smoltification and were of adequate size (18.9 fpp with a mean fork length of 129.0 mm). Estimated escapees, based on unique PIT tag detections (n = 55) expanded by tag rate totaled 360 fish prior to release (approx. 1.3% of the rearing group). Release was concluded on April 29 after visual observation determined the pond empty. For a summary of acclimation details, please refer to Table 1.

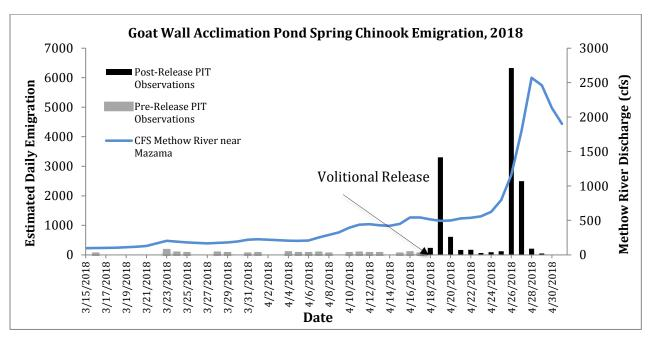


Figure 1. Emigration (numbers based on PIT tag detections) vs. flow at Goat Wall Pond, 2018.

Table 1. Acclimation details for the Goat Wall Pond, 2018.

Release Year	Site	Program	Acclimated #'s	Transfer Date	Release Date	Size at Transfer (FPP)	Size at Release	PIT Tags transferred
2018	Goat Wall	DCPUD Spring Chinook	27,970	3/15/18	4/18/18	25.7	18.9	4,425

4.2 Survival Metrics

4.2.1 In-pond, Release-to-McNary, and Tagging-to-McNary Survival

A total of 2,918 unique PIT tags were detected during the Goat Wall outmigration. All detection systems operated without interruption, however calculated detection efficiencies were limited to 50.8% at the outlet arrays (Table 2). Similarly seen in 2017, low detection rates were attributed to a high proportion of "tag collisions". These occur when multiple PIT tags are identified within the array detection zone, causing signals to interfere with one another, decreasing the measurement accuracy of the detection system. These decreased efficiencies at the outlet arrays result in highly variable margins of error with regard to calculated survivals estimates (i.e., estimated number of tags exiting the pond); please refer to *Section 3.2.1 Juvenile Survival*, above. Due to the low detection efficiencies, we also calculated in-pond survival using the predation model; estimated consumption (n = 445) + known mortality (n = 120). In-pond survival estimates were similar; predation model was 98.0% while PIT tag expansion resulted in 97.8%. Predator species documented at Goat Wall Pond were Common Merganser (*Mergus merganser*), Hooded Merganser (*Lophodytes cucullatus*), and American Mink (*Neovison vision*).

YN staff will continue to work to improve detection capabilities at the outlet arrays in 2019 (e.g., installation and staggering of additional antennas capable of minimizing tag collision between points of detection, addition of antennas within the pond area prior to release).

Table 2. Estimates of Detection Eff. & In-Pond Survival for the Goat Wall Pond, 2018.

Total PITs Transferred	4,425
Unique Outlet Detections	2,198
Unique Downstream Detections	1,196
Downstream and Outlet Detections	594
Detection Efficiency	50.8%
Est. PITs Released	4,326
Est. In- Pond Survival	97.8%

Mean travel time between paired release groups; Goat Wall Pond (treatment) and Methow FH (control), to downstream detection locations was similar (Table 3), and likely attributed to similar hydrological conditions experienced during emigration. Since observed detections at the lower Methow River PIT tag array continue to be ineffective (# of detections ≤ 10 in most years) for high degree of confidence in estimating in-basin travel time, Rocky Reach Dam juvenile by-pass array was used as an alternate downstream detection point to better represent emigration travel time.

Table 3. Mean Travel Times for Goat Wall Pond and Methow Fish Hatchery from release to downstream detection locations, 2018.

Release	To Rocky	Reach Dam (R	To McNary Dam (RKM 470)			
Location	Mean Travel Time (d) ¹ n		SE (d)	Mean Travel Time (d) ¹	n	SE (d)
Goat Wall Pond	10.3	405	0.36	23.5	72	0.63
Methow FH	11.7	275	0.50	23.2	66	0.86

^{1 -} Harmonic Mean value

In-pond, release-to-McNary, and tagging-to-McNary survival rates for the two release groups appeared to be comparable (Figure 2). Analogous results may be attributed to similar hydrologic conditions during emigration and detection rates observed at mainstem, Columbia River facilities. Releases from Methow FH were initiated on April 16, two days prior to the Goat Wall Pond release.

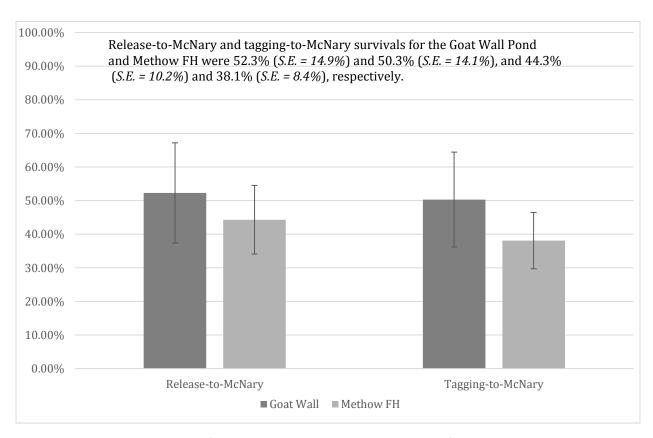


Figure 1. Juvenile survival metrics for the Goat Wall site, 2018. Survival rates for Methow FH spring Chinook releases are provided for reference.

4.2.2 Adult Survival and Homing Fidelity

Analysis of smolt-to-adult survival rates (SARs) and spawner distribution/homing fidelity for Project release years (BY2008 – 2013), using the most current available information, will be provided in the multiyear, summary report in 2020.

5.0 Project Development

For the 2018 calendar year, project development captured in PISCES Statement of Work (SoW) included the initiation/continuation of multiple site developments to implementation an increased distribution of acclimated releases groups.

- Objective 1: Continue development of a steelhead acclimation site in the upper

- Wenatchee; primarily on Nason Creek to alleviate the need for direct plants currently being conducted.
- Objective 2: Continue development of a spring Chinook acclimation site in the upper Wenatchee
- Objective 3: Continue development of a spring Chinook and/or steelhead acclimation release sites

5.1 General

As stated in the previous 2017 report, NEPA compliance through the Environmental Assessment (EA) process was completed with a Finding of No Significant Impact (FONSI). Finalization of the EA/FONSI was reliant on ESA consultations being concluded that were prepared through NOAA's National Marine Fisheries Service (NMFS) and USFWS Ecological Services (ES) offices. The SEPA lead; Washington Department of Fish & Wildlife, concluded through a Determination of Non-significance (DNS) that the environmental analyses outlined within the EA were adequately and appropriately covered and therefore adopted. The NOAA-NMFS informal consultation outlined proposed construction, maintenance, and operation of the Powerline Acclimation Pond and determined to not likely to adversely affect (NLAA) listed or threatened species as well as associated critical habitat. A Letter of Concurrence (LOC) was provided by NOAA-NMFS that stated those impacts would not adversely affect the species of concern during this consultation. For this project, NEPA, SEPA and ESA coverage have been completed.

5.2 Powerline Acclimation Site (Upper Wenatchee; Nason Creek steelhead)

As detailed in the 2017 report, the proposed site would include construction of a 5,000 sft pond with an average rearing depth of 4 feet. The two roughen channels (3% slope preference) for both inlet and outlet to the pond site would allow for upstream/downstream access by fish of all life histories. Operations would occur as spring acclimation of up to 75,000 steelhead yearlings (currently direct planted into Nason Creek) that would be transported to the site mid-March from Chiwawa Acclimation Facility (overwintering location) and released late April/early May (Appendix D). Designs stayed consistent with updates provided in 2017. The selected engineer (FishEngineers, Inc.) provided an impact assessment map to quantify the disturbance areas during construction and help assess the level of revegetation required post-project implementation. Areas were flagged with different color ribbon to identify pond edge (blue ribbon) and impact areas for construction (pink ribbon). Bidding process was conducted, a

contractor was selected, and an on-site pre-construction meeting was performed on July 23, 2018. Due to delays in receiving both USACE and WSDOE permits, the project was pushed to 2019. Construction and engineering contracts were amended to run through December 2019 to ensure a re-bid was not needed. Updated cost estimates due to material rates will be provided during future pre-con meetings.

As mentioned in 2017, a long term Land Use Agreement (LUA) was amended and completed to allow construction through December 2019. The creek, named as Upper Whitepine, is a year round spring fed water source able to produce between 1.5 and 2.0 cubic feet per second. Proposed construction location is within a current BPA powerline transmission easement. As previously mentioned in past reports, YN had secured a Land Use Agreement (LUA) for access/construction/use within the aforementioned easement. A second addendum of the original agreement was required to extend the timelines for construction purposes and secured for construction in 2019. Specific conditions for the term of the LUA are outlined within the agreement (Appendix E; TERR-3, BPA Case No. 20130431).

Landowner negotiations and legal review of a long term license agreement were completed on August 22, 2018. The fully executed license agreement provided a 20 year commitment to the project with a one time, 5 year option to extend if both parties are in agreement.

Site permitting continued for the project. A Joint Aquatic Resources Permit Application (JARPA) was prepared February 2018 in an attempt to obtain several permits pertinent to the project. A Washington State Department of Ecology (WSDOE) Clean Water Act 401 permit application was submitted March 2018 and contingent on the finding of the United States Army Corp of Engineers (USACE) 404 permit process (also submitted in March 2018). The USACE permit was completed on October 1, 2018 (and one of the reason why the project wasn't conducted in 2018 as expected) with a Nationwide Permit 7 (Reference- NWS-2018-218). Within in the permit, it stated the authorized work complies with WSDOE Water Quality Certification (WQC) requirements and no further coordination will be required.

A Hydraulic Project Approval (HPA) for instream work during construction through Washington Department of Fish & Wildlife was also required. A revegetation plan provided by Grette & Associated was modified and finalized in February 2017 after review from the landowner and agreement to what would be needed for mitigation purposes. The HPA application was submitted in March 2018. State review occurred and completion was with an approved HPA June 2018 (Permit #- 2018-2-92+01).

A Substantial Shoreline Development Permit (SSDP) and Riparian Variance Criteria (RipV) Permit were required by Chelan County. The application was prepared and submitted in 2017 for review and approval. Chelan County SSDP and RipV process began in in 2017. The completed application package was reviewed and approved with a Notice of Application (NoA) posted onsite in March 2018 for 30 days. With no comments received, the final Hearing Examiner decision was conducted and approved May 2018 (Application # SDP2018-071; RipV2018-072).

5.3 Trinity Acclimation Site (Upper Wenatchee; Chiwawa spring Chinook)

The proposed site is a shared site with Mid Columbia Coho Reintroduction Project (MCCRP) which would include pond creations/circular tanks for a proposed 100,000 coho juvenile smolt release. Specific to the UCSCSA project, use of an existing pond as well as one, 30′ fiber glass circular pond enclosed to overwinter up to 35,000 spring Chinook to the pre-smolt, release phase is being proposed. The existing pond measures at 60 feet wide by 90 feet long with an average of 4 feet depth. This pond will be enclosed with a seine/barrier net as used at other acclimation sites employed by YN FRM. Years of snorkel observations determined that ESA listed fish species do no reside in the pond. Operations would occur as overwintering within the enclosed circular (October/November through March) followed by a transfer to the existing earthen pond for final acclimation and release (March through May). Water sources would be primarily Phelps Creek surface water with an anticipated back up well for emergency use. Existing spring Chinook production would be used (currently released at Chiwawa Acclimation Facility; Appendix F).

Water quality impacts, wetlands review, and cultural sources evaluations were prepared and concluded there would be no harm in moving ahead with this project. Water quality sampling of both incoming and outgoing water supplies were conducted and results demonstrated that there several metals were at or above DOE/EPA toxic substance standards for aquatic life (WAC-173-201A-240; Table 240) but fell within human health protection standards. What is unclear within these set parameters are what the designated standards and level of precision within "aquatic life" and how that directly relates to salmonids. Currently, background research in being conducted, a study plan is being developing for a multi-year, small scale pilot for coho juvenile rearing at the site during the months of expected acclimation (October-May). Expected implementation of the pilot study is scheduled for fall 2019.

6.0 Conclusions

Overall, acclimation at the Goat Wall Pond in 2018 was successful. The group achieved a target size within established parameters with a low mortality rate, and minimal predation observed throughout the season. Staff will continue efforts to improve detection capabilities at this location in 2019 (e.g., installation of additional antennas capable of minimizing tag collision between points of detection). Acclimation activities in 2018 were intended to meet objectives outlined in UCSCSA Project and TRP by continuing efforts to maximize efficacy of the supplementation effort by acclimating and releasing smolts in locations where they will return to high quality spawning and rearing habitat.

Project development made strides in securing SOAs for use of production from the various ESA programs as well as conduct site specific environmental reviews.

7.0 Acknowledgements

We are thankful to the many people involved in the Upper Columbia Spring Chinook and Steelhead Acclimation Project. Bonneville Power Administration funded the project; Rob Shull administered the funding and contracting. Tom Scribner, project manager, provided program oversight and direction. Kraig Mott provided oversight and management of the daily operation of the acclimation pond, data collection, and data management. We would also like to thank WDFW, USFWS, Chelan County PUD, Douglas County PUD, Grant County PUD, the HCP Hatchery Committees, and the PRCC Hatchery Sub-Committee for their willingness to use mitigation program hatchery fish in this Project.

8.0 Literature Cited

Anchor QEA LLC. 2015. Evaluation of Water Quality Impacts from Acclimation of Steelhead at Powerline Acclimation Site. (technical memo). Project Number: 140595-01.01.

Anchor QEA LLC. 2015. Evaluation of Water Quality Impacts from Acclimation of Spring Chinook Salmon at Trinity Acclimation Site. (technical memo). Project Number: 140595-01.01

Columbia River Inter-Tribal Fish Commission. 2014. Wy-Kan-Ush-Mi Wa-Kish-Wit, Spirit of the Salmon: The Columbia River Anadromous Fish Restoration Plan of the Nez Perce, Umatilla, Warm Springs, and Yakama Tribes. 2014 Update. Portland Or.

Ford, M.J., S. Howard, A.R. Murdoch, and M.S. Hughes. 2013. Monitoring the reproductive success of naturally spawning hatchery and natural spring Chinook salmon in the Wenatchee River. *Report to:* Bonneville Power Administration, Project Number 2003-039-00. Portland Or.

Grette & Associates 2014. *Powerline Parcel Wetland Review, Tax Parcel Number 261605-120-100, Chelan County, WA* (technical memo).

Grette & Associates 2014. *Mid Columbia Coho Restoration Project-Trinity Priority Habitat, Species and Plant Analysis, Chelan County, WA. File No: 9662* (technical memo).

Integrated Hatchery Operations Team. 1995. Policies and procedures for Columbia Basin anadromous salmonid hatcheries, annual report 1994. *Prepared for:* U.S. Department of Energy Bonneville Power Administration, project number 92-043. Portland Oregon.

Williamson, K.S, A.R. Murdoch, T.N. Pearsons, E.J. Ward, and M.J. Ford. 2010. Factors influencing the relative reproductive fitness of hatchery and wild spring Chinook salmon (*Oncorhynchus tshawytscha*) in the Wenatchee River, Washington, USA. Can. J. Fish. Aquat. Sci. 67: 1840-1821.

Appendix A

Upper Methow Spring Chinook Acclimation Plan

Upper Methow Spring Chinook Acclimation Proposal

Upper Columbia Spring Chinook and Steelhead Acclimation Project (BPA Project #200900100)

4 March 2015

Prepared by Keely Murdoch, Yakama Nation Fisheries Resource Management

1.0 Background

1.1 YN's Expanded Acclimation Project

YN's Upper Columbia Spring Chinook and Steelhead Acclimation Project (BPA Project #2009-00-001) is based on the premise that acclimating salmon and steelhead in a manner that mimics natural systems can increase the effectiveness of integrated (conservation) hatchery programs by enhancing homing of adult fish to target reaches and can be used to improve the Viable Salmonid Population (VSP) status of ESA listed spring Chinook and steelhead.

The Columbia River Basin Fish Accords (MOA) recognize that hatchery actions can provide important benefits to ESA listed species. This Project seeks to improve the efficacy of current supplementation programs by providing additional short-term acclimation sites to enhance homing of adult salmon to identified reaches, which may contribute to improved productivity and survival.

The concept of acclimating salmon smolts in 'natural' ponds has been thoroughly tested over the last decade as part of YN's coho restoration project in the Wenatchee and Methow Rivers. The coho restoration project has demonstrated both high survival rates (juvenile and adults) as well as adult returns with SARs comparable or higher than established supplementation programs in the Upper Columbia (YN 2010). The success of YN's coho restoration project in the Wenatchee and Methow basins has also demonstrated that short-term acclimation will attract fish back to the areas where they were released rather than the hatchery facility where they were raised, effectively changing the spawner distribution (Kamphaus et al., 2013)

Beginning in 2014, as a result of the HCP No-Net-Impact (NNI) recalculation, spring Chinook smolt release numbers from most conservation hatchery programs in the Methow and Wenatchee basins were significantly reduced. Because of this reduction, we believe it is crucially important that each program be operated in a manner that maximizes efficacy of the

supplementation effort by acclimating and releasing smolts in locations where they will return to high quality spawning and rearing habitat.

1.2 Methow Spring Chinook

Spring Chinook that are released from the Methow FH and WNFH have a spawning distribution significantly different than that of natural origin fish (Figure 1; Murdoch et al., 2011).

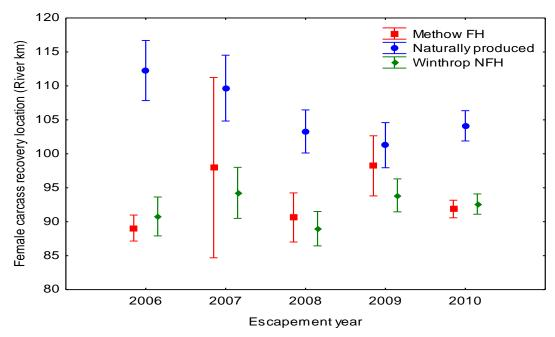


Figure 1. Mean spawner distribution based on female carcass recovery of hatchery and natural origin spring Chinook in the Methow River (Murdoch et al., 2011).

Similarly, the most recent data (2006-2013) indicates the average spawn distribution for Hatchery Origin fish released from the Methow Fish Hatchery is rkm 92 compared to rkm 104 for natural origin fish (Snow et al., 2014).

The difference in proportional spawner distribution (2005-2013) within each origin by upper, middle, and lower reaches for spring Chinook in the Methow River is further illustrated in Figure 2. Figure 2. does not depict spawner composition by reach, rather the proportional distribution of hatchery and natural origin spawners respectively. Figure 2 clearly illustrates that proportionately greater hatchery fish spawn in the lowermost reaches while proportionately greater natural origin fish spawn in the upper most reaches.

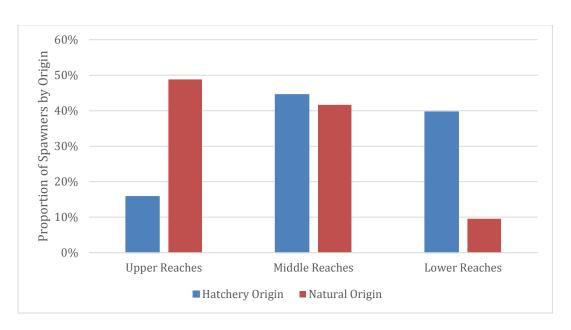
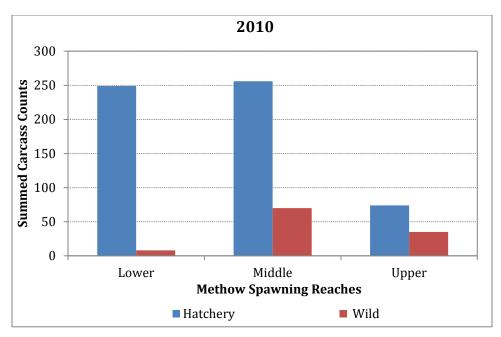
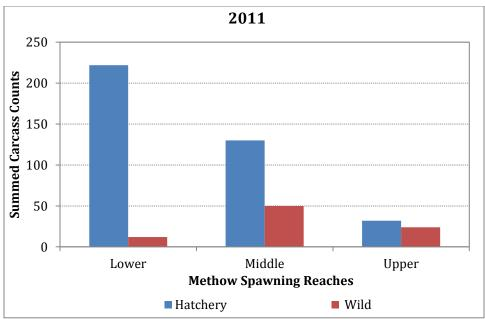
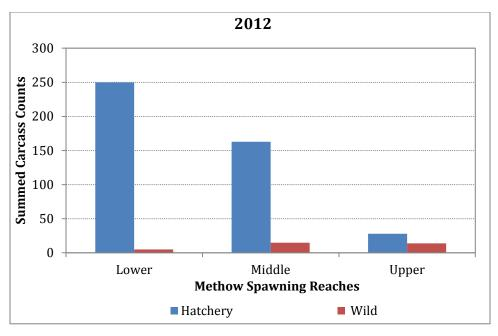


Figure 2. Spawning distribution of hatchery and natural origin spring Chinook in the Methow River as measured by female carcass recovery location (Upper Reaches = M11-M15 including the Lost River and Early Winters Creek, Middle Reaches = M8-M10 including Hancock Springs, Lower Reaches = M4-M7 including the hatchery outfalls and Wolf Creek; Data extracted 2005-2013 annual reports).

The skewed spawning distribution along with high densities of hatchery fish could be a contributing factor to the low productivity observed in the Methow River. We believe that the difference in spawner distribution can be directly attributed to hatchery spring Chinook imprinting and homing to Winthrop NFH (Rkm 81) and Methow FH (Rkm 85) from which the fish are reared and released. Figure 3 shows the numeric representation of hatchery and wild carcasses in each survey reach of the Methow River. Hatchery fish outnumber wild fish in each spawning reach. Moving forward in 2015 and beyond, densities of hatchery origin fish on the spawning grounds should be reduced through a significant reduction in release numbers and may be reduced by adult management; however without some method to attract adult returns to the uppermost reaches we do not expect the spawner distribution to change. Therefore, additional spawners may be desired in reaches that are underutilized by spawners.







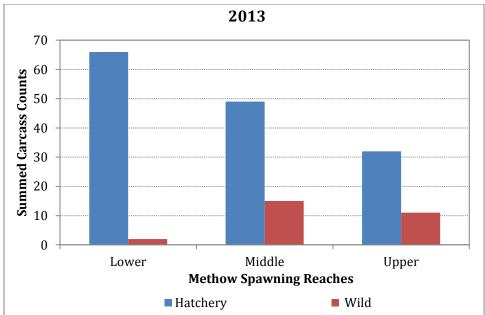


Figure 3. Number of hatchery and wild origin carcasses in Methow River survey reaches in 2010-2013. Reaches are different sizes and contain varying amounts of spawning habitat. (Upper Reaches = M11-M15 including the Lost River and Early Winters Creek, Middle Reaches = M8-M10 including Hancock Springs, Lower Reaches = M4-M7 including the hatchery outfalls and Wolf Creek)

The fundamental assumption behind supplementation is that hatchery fish returning to the spawning grounds are 'reproductively similar' to naturally produced fish; inherent in the supplementation strategy is that conservation hatchery fish released from acclimation ponds and naturally produced fish are intended to spawn together and in similar locations. If

supplemented fish are not fully integrated into the naturally produced spawning population, the goals of supplementation may not be achieved (Hays et al., 2007). For this reason, Objective 5 within the Monitoring and Evaluation plan for PUD Hatchery Programs (Hillman et al., 2013) is focused on evaluating if hatchery and natural origin fish have similar run timing, spawn timing, and spawning distribution, or are meeting management expectations.

Despite reductions in release numbers of spring Chinook and steelhead from CCPUD, DCPUD, and GCPUD supplementation programs (in 2014), we have no reason to expect a change in the distribution of hatchery origin spawners, only the number of spawners on the spawning grounds. We believe that the future spawning distribution of hatchery fish will not change unless changes under the forthcoming release reductions, but that incorporating a remote acclimation release strategy will enhance homing of hatchery fish to desired reaches.

2.0 Goals and Objectives

The long-term measure of success would be realizing similar spawning distributions of conservation hatchery origin spring Chinook and natural origin returns, as assessed by Objective 5 in the Monitoring and Evaluation Plan for PUD Hatchery Programs (Hillman et al., 2013).

However a release of 25,000 acclimated spring Chinook may be insufficient to shift the overall spawner distribution of hatchery fish in the Methow basin since most (81%) of the Methow FH conservation program smolts will be released directly from the hatchery.

Rather, we view this as a research proposal to answer critical uncertainties surrounding acclimation, and homing fidelity under the new management paradigm, which will operate under pHOS/PNI targets and is expected to incorporate removal of hatchery fish through adult management practices.

With this proposal we will address the following short term objectives:

1) To determine if conservation hatchery fish spawner distribution can be altered through short —term spring acclimation in the Upper Methow basin.

Success for objective 1 will be a measureable change in spawning location for acclimated hatchery fish compared to hatchery fish released from Methow FH (See Data Analysis for details).

2) To determine what proportion of acclimated hatchery fish home back to Methow FH and are collected during adult management activities

There is no success or failure metric for Objective 2. Rather hatchery return rate data will be used to develop any future acclimation plans (beyond this proposal) and will be used to

determine appropriate release numbers of spring Chinook in the upper Methow such that we do not exceed PNI/PHOS targets through an in ability to attract fish back to the hatchery (See Adaptive Management for details).

3) To compare project performance indicators (tagging-Rocky Reach/McNary survival, SARs) between acclimated and non-acclimated releases.

We consider success for Objective 3 to be either no change or an increase in survival rates for acclimated releases compared to non-acclimated releases (See Data Analysis and Adaptive Management for details).

3.0 Project Proposal

To encourage hatchery origin spring Chinook adults to distribute (and spawn) farther upstream than fish released from Methow Fish Hatchery the YN proposes to acclimate 25,000 Chinook pre-smolts from Methow Fish Hatchery at YN's Goat Wall acclimation site (Figure 4) beginning in spring 2016 and extended for five years.

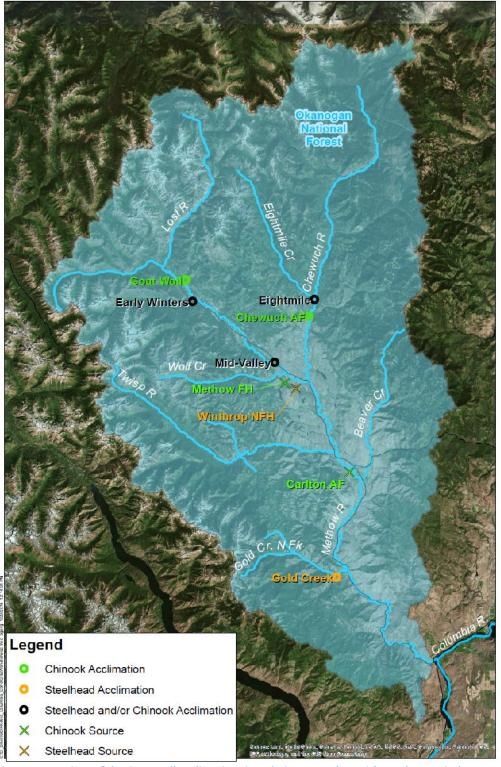


Figure 4. Locations of the Goat Wall Acclimation site relative to Methow Fish Hatchery, Winthrop NFH and other potential acclimations sites in the Methow Basin.

3.1 Upper Methow Release Numbers

Appropriate release numbers in the Upper Methow should be driven by spawner carrying capacity, estimated wild fish abundance, and available habitat. Reach based estimates of carrying capacity do not exist in the Methow basin, but could be estimated from basin-wide carrying capacity estimates. Mackey (2014), estimated the Methow Basin spawner Capacity (Ksp) to be either 2,962 spawners (Ricker S-R model 1992-2006) or 2,173 (Ricker S-R model 95th quantile; 1992-2006). Other estimates have ranged from a high of 4,077 (Fisher) to a low value of 782 (Mullen et al., 1992).

Recovery Criteria for spring Chinook in the Methow Basin requires a minimum abundance of 2,000 natural origin spawners (12-year geo-mean) for delisting. Using the delisting criteria as a minimum escapement target and the current distribution of NOR spawners in the Methow River, we can estimate a minimum number of spawners which may be appropriate for the Upper Methow River (Table 1; as defined as reaches M11-M15, including the Lost River and early Winters Creek). The mean NOR spawner abundance in the upper Methow River (reaches M11-M15, including the Lost River and Early Winters Creek) for years 2005-2013 has been 89 (Table 1). A minimum target number of hatchery origin spawners in the upper Methow River could then be 405 (minimum abundance goal based on delisting criteria— average NOR abundance; 837-185 =652) which is far greater than the expected return from this acclimated release, leading us to believe that spawner capacity exists in the reaches near the proposed acclimation site.

Table 1. Mean number of NOR spawners in Upper Methow River and minimum additional spawners required to reach abundance target.

Reaches	Mean number NOR spawners (2005-2013)	Current Proportion of NOR spawners (2005-2013)	Estimated Minimum Spawner Abundance Needed	Additional Spawners Required for Minimum Abundance
Upper Methow Reaches (M11- 15, Lost River, Early Winters)	89	20.2%	405	316
Middle Methow Reaches (M8- 10, Hancock Springs)	96	21.8%	436	340
Lower Methow Reaches (M4- M7, Wolf Creek, Hatchery Outfalls)	17	3.9%	79	62
Combined Methow River Reaches	203	45.9%	919	716
Chewuch River	164	36.6%	731	567
Twisp River	76	17.4%	349	273
Combined Methow Basin	441	100%	2000	1559

While suitable spawning space exists, this project will be implemented in such a manner as to increase the spawning escapement in the upper Methow River while working within the permit required sliding scale of pHOS or PNI. In a typical year, a release of 25,000 smolts from Goat Wall pond would yield 88 adult returns (Table 2) back to the basin (with no adult removal); with adult removal this number could be markedly reduced.

Table 2. Anticipated number of returning spring Chinook adults from a release size of 25,000 at the Goat Wall Site. Acclimation Pond based on minimum, mean, and maximum SARs observed at Methow FH for brood years 2000-2007 (Snow et al. 2014).

Target Number of Smolts	Anticipated Number of Adults Returned						
Target Number of Smorts	Maximum SAR	Mean SAR	Minimum SAR				
Upper Methow: Goat Wall Pond (25,000)	203 (0.81%)	88(0.35%)	28 (0.11%)				

3.2 Goat Wall Acclimation Site

The Goat Wall acclimation site is accessed through privately owned property and consists of a watered slough located downstream from the Lost River. Water to the pond is supplied through a diversion on Gate Creek and through natural groundwater seepage (Cold Creek). A temporary seine net system would be used to contain hatchery spring Chinook during the acclimation period. The Lost River Rd provides access to the site and is plowed during the winter. The site measures 0.08 acres (30' x 110') and is approximately 9500 cu ft. We have observed the cfs ranging from 3.85 cfs (in May 2011) up to 11.6 cfs (July 2014). Regular flow monitoring is scheduled to occur during the spring of 2015. The site has a capacity to hold up to 30,000 fish at 16 fish per pound at densities less than 0.06 lbs/cu ft/in

3.2.1 Fish Transportation Procedures

Spring Chinook pre-smolts would be transported in March (preferably by WDFW tanker truck) from Methow FH to the Goat Wall location. Current fish-transport procedures include crowding and loading into distribution trucks via a fish pump. Water will be tempered as appropriate. Fish are tempered to within 3°C of the receiving water prior to release. Loading densities may range from 0.3 to 0.5 pounds of fish per gallon of water consistent with IHOT standards.

3.2.2 Fish Condition, Growth, and Health Monitoring

A pre-transfer fish health examination will be conducted by WDFW fish health specialists. Once in the acclimation site, fish will be monitored daily by staff for signs of disease symptoms (lethargic behavior, skin coloration, visible lesions, caudal fungus, etc.) through visual observations, feeding behavior and monitoring of daily mortality trends. Additionally, staff will collect data from a random sample of approximately 100 fish on a weekly basis. Weekly sampling will include a general assessment of fish condition, stage of smoltification, fish length and fish weight so that growth rates and condition factors maybe be assessed. A fish health

specialist will be contacted if any disease symptoms are noted. If required, YN staff under the direction of the fish health specialist will provide treatment for disease.

3.2.3Release

Spring Chinook would be released as close as possible to the agreed upon size target (15 fpp). Targets are subject to change at the discretion of the HCP and PRCC Hatchery Committees. Spring Chinook will be volitionally released from the acclimation site by removing the barrier net mid-to-late April. Release typically begins when > 90% of the acclimated group is displaying visual signs of smoltification (identified by transitional and/or smolt stage), target fpp is met and releasing into favorable river conditions (high water events). The release will truly be volitional; no fish will be pushed out of the pond. Our experience with spring Chinook in natural ponds indicates that they leave the pond within 7-10 days of removing the barrier net.

4.0 Adult Return Rates and Adult Management

Historic adult return rates from the Methow Fish Hatchery can be found in Table 2 below.

Table 3. Brood year, number of smolts released, adult returns, and SAR (%) from the Methow Fish Hatchery (data source: Snow et al. 2012).

Brood Year	Smolt Released	Adult Returns	SAR (%)
1996	202,947	500	0.246
1997	332.,484	821	0.247
1998	435,670	2300	0.528
1999	180,775	145	0.080
2000	266,392	852	0.320
2001	130,787	508	0.388
2002	181,235	599	0.331
2003	48,831	57	0.117
2004	65,146	316	0.485
2005	156,633	328	0.209
2006	211,717	1,714	0.810
2007	119,407	515	0.431
Mean	194,335	721	0.349

Based on the mean SARs (%) from previous releases, we would expect an average of 88 adults to return to the Methow River from a release of 25,000 smolts (Table 3).

The historic SARs for hatchery fish (Table 3) along with historic estimates of natural origin spawners in the Methow River can be used to provide a retrospective analysis of what we may be able to expect for PNI and pHOS metrics given the release of 25,000 in the Upper Methow River and assuming no adult removal. This retrospective analysis provides insight into what PNI

values could be in the future (Table 4). Based on this analysis, it is clear that even in the absence of adult management, numbers of fish proposed for acclimation in the upper Methow River alone will not result in exceedance of the sliding scale of allowable pHOS presented in the DRAFT Methow Spring Chinook Section 10 Permit (NMFS, In Prep). However, it is unrealistic to expect that fish released as part of this project would be the only fish on the spawning grounds. Similarly, it is also unrealistic to expect that spring Chinook released from this project would not be attracted back to the Methow FH and would not be removed in adult management activities.

Table 4. Forecast of adult returns and PNI using a retrospective analysis of SARs and NOR spawning escapement. This analysis assumes ALL returning hatchery fish spawn in the Methow River and are NOT removed during adult management activities.

Return	NORS		Hatchery	Hypothetical	Hypothetical Proportion	Target	PNI	PNI		
Year	Basin Total	Methow	SAR ^a	Hatchery Return	Hatchery	Natural	Basin-wide PHOS ^b	(pNOB = 1)	(pNOB = 0.75)	
2000	950	611	0.0032	80	0.12	0.91	0.2	0.89	0.87	
2001	1832	594	0.0039	98	0.14	0.89	0.1	0.88	0.84	
2002	345	86	0.0033	83	0.49	0.39	0.4	0.67	0.60	
2003	58	8	0.0012	30	0.79	0.29	Anything	0.56	0.48	
2004	488	199	0.0043	123	0.38	0.71	0.4	0.72	0.66	
2005	527	221	0.0021	53	0.19	0.69	0.3	0.84	0.80	
2006	328	128	0.0033	30	0.39	0.61	0.4	0.72	0.66	
2007	266	152	0.0012	30	0.16	0.84	Anything	0.86	0.82	
2008	298	172	0.0049	123	0.42	0.59	Anything	0.72	0.64	
2009	564	261	0.0021	53	0.17	0.83	0.3	0.86	0.82	
2010	601	290	0.0081	203	0.41	0.59	0.3	0.71	0.65	
2011	961	432	0.0043	108	0.20	0.85	Anything	0.83	0.79	
Mean	602	262	0.0035	89	0.32	0.68		0.77	0.69	

a. For the purposes of this exercise hatchery SARs were matched with return year NORs based on a 4-year age class return

b. Green shading represents pHOS values with those allowed in the Draft Methow Spring Chinook BiOp. Red shading represents pHOS values exceeding those allowed in the Draft Methow Spring Chinook BiOp.

Data from spring Chinook reared at the Methow FH and short term acclimated in the Chewuch Acclimation Pond (AP) indicate that on average 43% will 'stray' back to the Methow River (Murdoch et al., 2011), presumably due to attraction back to the Methow FH where they were reared. In some years this figure has been as low as 0% for BY 1994 (which generated only 2 hatchery returns so straying could not really be evaluated) and as high as 88% for BY 2001. Table 5 presents the same data as Table 4 but assumes that 43% of the spring Chinook acclimated at the Goat Wall pond will be attracted back to the Methow FH and removed from the spawning population during adult management activities.

Based on the analysis presented in Table 5, we expect an acclimated release of 25,000 spring Chinook smolts from Goat Wall to result in an increase of spring Chinook spawners using habitat areas in the upper Methow while making anticipated pHOS and/or PNI targets achievable.

Table 5. Forecast of adult returns and PNI using a retrospective analysis of SARs and NOR spawning escapement. This analysis assumes 57% of returning hatchery fish spawn in the Methow River and 43% are removed during adult management activities.

Return	NO	Rs	Hatchery		% HORs Hypothetica		Hypothetical Proportion of Run		Target Basin-	PNI	PNI
Year	Voor Rocin	Methow	SAR ^a	l Hatchery Return	removed at MFH	l HORS to spawn	Hatchery	Natural	wide PHOS ^b	(pNOB = 1)	(pNOB = 0.75)
2000	950	611	0.0025	80	43%	45.6	0.07	0.91	0.2	0.94	0.92
2001	1832	594	0.0028	97.5	43%	55.6	0.09	0.89	0.1	0.92	0.90
2002	345	86	0.0053	82.5	43%	47.0	0.35	0.39	0.4	0.74	0.68
2003	58	8	0.0008	30	43%	17.1	0.68	0.29	Anythin g	0.59	0.52
2004	488	199	0.0032	122.5	43%	69.8	0.26	0.71	0.4	0.79	0.74
2005	527	221	0.0039	52.5	43%	29.9	0.12	0.69	0.3	0.89	0.86
2006	328	128	0.0033	82.5	43%	47.0	0.27	0.61	0.4	0.79	0.74
2007	266	152	0.0012	30	43%	17.1	0.10	0.84	Anythin g	0.91	0.88
2008	298	172	0.0049	122.5	43%	69.8	0.29	0.59	Anythin g	0.78	0.72
2009	564	261	0.0021	52.5	43%	29.9	0.10	0.83	0.3	0.91	0.88
2010	601	290	0.0081	202.5	43%	115.4	0.28	0.59	0.3	0.78	0.72
2011	961	432	0.0032	107.5	43%	61.3	0.12	0.85	Anythin g	0.89	0.86
Mean	602	262	0.0035	88		50	0.23	0.68		0.83	0.79

a. For the purposes of this exercise hatchery SARs were matched with return year NORs based on a 4-year age class return

b. Green shading represents pHOS values with those allowed in the Draft Methow Spring Chinook BiOp. Red shading represents pHOS values exceeding those allowed in the Draft Methow Spring Chinook BiOp.

5.0 Sources of Uncertainty

Like most field research, uncertainties and unforeseen events may limit our ability to address the three objectives described above.

- 1) Because we are only proposing to acclimate and release 25,000 smolts, low return rates (below average) may result in an insufficient number of returning adults from which to fully address the three objectives and answer critical uncertainties.
- 2) There is some variability in performance of fish acclimated in natural ponds. We generally believe that natural ponds result in benefits to acclimated fish, including more natural coloration, exposure to natural food sources, and predator avoidance skills. However in the history of our use of natural ponds for acclimation, we have come to realize that fish perform better in some ponds than other ponds. On rare occasions this has caused us to recommend discontinuing use of a pond. Goat Wall is a new acclimation pond, and we have not acclimated fish at this location previously. However, smaller, protected acclimation sites (like Goat Wall) seem to work better than large open sites.
- 3) Adult Management (removal of hatchery adults from the spawning population) is a new strategy in the Methow River. It is unknown at what rates managers will be able to extract fish from the population. It is possible that over extraction of the acclimated fish could occur in which case we may not be able to address the three objectives outlined above. Similarly it is possible that an insufficient number of hatchery fish will be extracted, allowing the hatchery program to exceed pHOS/PNI goals. Additionally, if hatchery fish are not collected/removed evenly from throughout the run there is a possibility that some segments of the spawning population may be differently affected than other.

6.0 Monitoring and Evaluation

Being able to address near term objectives described in Section 2.0 is key to being able to adaptively manage this acclimation project. The following describes the monitoring and evaluation approach for this project.

Objective 1: To determine if spawner distribution can be expanded through short-term spring acclimation in the Upper Methow Basin.

To accomplish Objective 1, all spring Chinook acclimated and released from Goat Wall will be marked with a unique CWT. Methods for collecting spawner location data based on carcass recovery and analytical details can be found in the Monitoring and Evaluation Plan for PUD

Hatchery Programs: 2013 Update (Hillman et al., 2013). All spawning ground, carcass recovery data and CWT extraction and reading will be completed by WDFW during implementation of the Douglas and Grant PUDs regular M&E activities (Objective 5 in Hillman et al., 2013).

Hypothesis:

 H₀: The distribution of hatchery origin redds from acclimated releases (Goat Wall Acclimation Site) = The distribution of hatcher origin redds from non-acclimated releases (Methow Fish Hatchery)

Measured Variables:

 Location (GPS coordinates) of female salmon carcasses observed on spawning grounds (Hillman et al, 2013)

Derived Variables:

- Location of female salmon carcasses at the historic reach scale and at the 0.1 km scale Data Analysis:
 - Graphic analysis and Yates' Chi-square analysis by reach.

We will consider Objective 1 successfully achieved if acclimated carcass recoveries are distributed in statistically greater numbers/proportions in the 'upper' reaches than would have occurred if acclimation was not implemented.

Objective 2: To determine what proportion of acclimated spring Chinook home back to Methow Fish Hatchery and are collected during adult management or broodstock collection activities.

As described above, all spring Chinook acclimated at Goat Wall will be marked with a unique CWT tag. CWT recovery necessary to meet objective 2 will occur at Methow FH by WDFW during spawning and adult management activities as normal to meet reporting and M&E objectives described in Hillman et al 2013, and by USFWS at WNFH. Alternatively detection of PIT tagged fish from both treatments (acclimated and non-acclimated) at the hatchery and at Wells Dam can be used to address Objective 2.

Hypothesis:

No hypothesis are being tested under Objective 2

Measured Variables:

- Count of CWT recovered by code at Methow FH
- Counts of CWT recovered by code at WNFH
- Counts of CWT recovered by code on the spawning grounds

Derived Variables:

- Estimates of fish return by code to Methow Fish Hatchery
- Estimates of fish return by code to Winthrop NFH
- Estimates of fish return by code to spawning grounds in the Methow Basin

Data Analysis:

CWT Analysis: The number of CWT fish from the acclimated release group recovered at the hatchery will be expanded based upon the in-hatchery sample rate and pre-release tag retention rate. The estimated proportion back to Methow Fish Hatchery will then be calculated based upon all in-basin tag recoveries for the acclimated release.

PIT Tag Analysis: The proportion of PIT tagged returns to Methow FH for the acclimated and non-acclimated release can be estimated by dividing the number of PIT tag detections/recovery at the hatchery by PIT tag detections over Wells.

There are no success or failure criteria for Objective 2. Hatchery return rate data for both acclimated and non-acclimated releases will be used to develop future acclimation proposals and make recommendations. Proportions of acclimated releases returning to the rearing facility will be used to recommend appropriate release numbers for spring Chinook in the upper Methow such that we do not exceed PNI/PHOS targets should the resource managers decide to continue acclimation beyond this 5-year plan.

Objective 3: To monitor project performance indicators and where appropriate, compare performance indicators to an on-station reference group.

Fish Condition and Growth

To monitor fish growth, condition and stage of smoltification a random sample of approximately 100 fish will be sampled weekly (for a total combined sample of 600-800 fish). Weekly sampling will include a general assessment of fish condition, visual assessment of smoltification, fish length and fish weight so that growth rates and condition factors may be assessed.

Success will be considered meeting size targets assuming fish are transferred to the pond at the appropriate size. There are no success criterial for the fish condition (k-factor). Fish condition (k-factor) will be used to retrospectively understand any observed differences in survival rates.

Release Monitoring and In-Pond Survival

Up to 7,000 spring Chinook within the site will be PIT tagged by YN. YN will design and install a PIT tag detection system at the sloughs' outlet to determine out-migration timing as well as produce an estimate of in-pond survival (following the volitional release and downstream migration). Additionally, daily predator observations will be recorded so that YN can respond in real-time to increased predation.

There is no success criteria for this metric, data from release monitoring will be used to identify predation rates at the pond and make changes if necessary (see Tagging-to McNary Survival and Tagging to Rocky Reach Survival for metrics from which we plan to measure juvenile survival success)

Tagging-to-McNary Dam and Tagging-to-Rocky Reach Survival

Equal groups of approximately 7,000 PIT tags will be applied to both the acclimated hatchery fish and the on-station release. Tagging will occur during the winter prior to acclimation and release. Because tagging occurs prior to transfer, the Tagging-to-Rocky Reach/McNary survival metric is inclusive of in-pond survival, and downstream migratory survival. Theoretically, Release-to-Rocky Reach/McNary Survival could be greater for acclimated releases than non-acclimated releases, therefore a potentially higher in-pond mortality rate could be ameliorated and later life stages. Therefore comparing Tagging-to-Rocky Reach/McNary survival rates for both on station and acclimated releases is a better comparison of overall juvenile survival than a Release-to-Rocky Reach/McNary metric.

Tagging-to- McNary Dam survival will be measured with PIT tags. Survival estimates for both tagging and release will use Cormack-Jolly-Seber estimates with associated standard errors for both survival and detection probabilities (Columbia River DART). These survival rates will be compared to like metrics from the Methow FH on-station release.

Hypothesis

• H₀: Tagging-to-Rocky Reach/McNary survival for acclimated fish = Tagging-to-Rocky Reach/McNary survival for Methow FH on station releases.

Measured Variables:

- Unique PIT tags at tagging
- Unique PIT tag detections at Rocky Reach/McNary Dam
- Unique PIT tag detections at John Day or Bonneville Dam

Derived Variables:

 Cormak-Jolly Seber estimates and standard error for both survival and detection probabilities using Columbia River DART

Data Analysis:

• Paired T-test by year for acclimated and on station releases

We will consider this metric successful if the tagging-to-Rocky Reach/McNary survival rates are equal to or greater than the on station releases.

Smolt-to-Adult survival

Smolt-to-Adult Return (SAR) rates will be calculated using the unique CWT for each acclimated release. SARs are typically reported in the PUD annual M&E report. SARs for the acclimated release can be compared to the on-station release by brood year.

Hypothesis

• H₀: Smolt-to-Adult survival rates for acclimated fish >= Smolt-to-adult survival rates for Methow FH on station releases.

Measured Variables:

• Numbers of CWTs recovered at the hatchery, spawning grounds, and in fisheries

Derived Variables:

• Estimated return to the basin with and without harvest.

Data Analysis:

 SARs for acclimated and non-acclimated release can be compared with a paired T-test by year.

We will consider this metric successful if the SARs for acclimated hatchery returns are equal to or greater than the on station releases.

7.0 Project Timeframe

Release would occur in 2016-2020. In-pond and in-hatchery assessment would also occur in those years. Field assessment of adult return rates and spawning distribution would occur in 2017-2023. Data collected from the spawning grounds and from the hatchery will occur during regular M&E activities described in Hillman et al. 2013.

The five year timeframe is designed to achieve the near-term objective described above, which address critical uncertainties. Pending results, the HCP HC and PRCC HSC may consider future opportunities to expand acclimation of Methow FH spring Chinook production. in 2019 based upon available information while the adult return data is collected through 2023.

8.0 Alternate Site: Early Winters Pond

As mentioned in 'Section 5.0 Sources of Uncertainty', the Goat Wall site is a new site that has not yet been used for acclimation. If it appears that in-pond survival at Goat Wall is lower than desired, or if for any other reason the site does not work well (such as difficult fish containment or changes in land owner agreement) we are also developing an alternate site. Early Winters Pond is also a potential site for future expansion of this project should the data generated in this 5-year plan warrant expansion and Early Winters Pond is officially accepted/incorporated into the Mid-Columbia Coho Program and/or as part of the Upper Columbia Salmon and Steelhead Acclimation Project. Early Winters Pond would be a constructed pond that is being evaluated as part of Mid-Columbia Coho BA Addendum, and the Upper Columbia Salmon and Steelhead Acclimation Project (in Prep). Site detail and development/construction plans for Early Winters Pond can be found in Appendix B.

6.0 Adaptive Management

Information collected through this project may be used by YN in the development of future proposals and can also be used by the resource managers to make decisions about spawner distribution, desired escapement levels, and hatchery release locations. Management decisions that may result from this data are within the purview of the resource managers and therefore will not be included in this research proposal. Similarly, decisions pertaining to hatchery operations are within the purview of the HCP Hatchery Committees and the PRCC Hatchery Sub Committees and therefore are not included within this proposal.

7.0 Literature Cited.

Hays, S., T. Hillman, T. Kahler, R. Langshaw, B. Lenz, A. Murdoch, K. Murdoch, and C. Peven. 2007. Analytical Framework for Monitoring and Evaluating PUD Hatchery Programs. Prepared for: Habitat Conservation Plans Hatchery Committees.

Hillman, T., M. Miller, A. Murdoch, T. Miller, J. Murauskas, S. Hays, and J. Miller. 2011. Monitoring and evaluation of the Chelan County PUD hatchery programs: five-year (2006-2010) report. Report to the HCP Hatchery Committee, Wenatchee, WA.

Hillman, T., T. Kahler, G. Mackey, J. Murauskas, A. Murdoch, K. Murdoch, T. Pearsons, and M. Tonseth. 2013. Monitoring and Evaluation Plan for PUD Hatchery Programs: 2013 Update. Prepared for: HCP and PRCC Hatchery Committees.

Kamphaus, C., R. Alford, K. Murdoch, M. Collins, K. Mott, and G. Robison. 2013. Mid-Columbia Coho Reintroduction Feasiblity Study: 20111 Annual Report. Prepared for: Project #1996-040-00, Bonneville Power Administration, Portland OR.

Mullan, J.W., K.R. Williams, G. Rhodus, T.W. Hillman, and J.D. Mcintyre. 1992 Production and habitat of salmonids in Mid-Columbia River tributary streams. U.S. Fish and Wildlife Service, Monograph 1, Leavenworth WA.

Murdoch, A., C. Snow, C. Frady, A Repp, M. Small, S. Blankenship, T. Hillman, M. Miller, G. Mackey, and T. Kahler. 2011. Evaluation of the hatchery programs funded by Douglas County PUD. Report to the Wells HCP Hatchery Committee, East Wenatchee, Wa.

Yakama Nation. 2010. Mid-Columbia Coho Restoration Master Plan. Prepared for: Northwest Power and Conservation Council, Portland OR.

National Marine Fisheries Service. In Prep. Methow Hatchery Spring Chinook section 10-DRAFT. Permit 18925. Portland Or.

Snow, C., C. Frady, A. Repp, B. Goodman, and A. Murdoch. 2014. Monitoring and Evaluation of the Wells Hatchery and Methow Hatchery Programs: 2013 Annual Report. Prepared for: Douglas PUD, Grant PUD, and the Wells HCP Hatchery Committee.

Appendix B

Rock Island/Rocky Reach HCP HC

Chewuch Acclimation Facility SOA

Rock Island and Rocky Reach HCP Hatchery Committee Statement of Agreement

Chewuch Acclimation Plan

November 20, 2013

Statement

The Rock Island and Rocky Reach HCP Hatchery Committees agree to acclimate Chelan PUD's Methow spring Chinook mitigation obligation (60,516 smolts) in the Chewuch Acclimation Pond as part of YN's Expanded Acclimation Project beginning with the 2015 release (BY2013) contingent upon the YN and Douglas PUD arriving at a lease agreement and subsequent approval by the HC for the use of the pond for coho and Chelan PUD spring Chinook. The smolts would be short-term acclimated between March and May. Starting in 2016 spring Chinook may be co-acclimated with coho salmon pre-smolts. Annual reports and monthly updates will be provided to the HCP HC.

Background

YN's Expanded Acclimation Project is based on the premise that acclimating and releasing salmon and steelhead smolts in select locations can increase the effectiveness of integrated (conservation) programs. YN intends to lease the Chewuch Acclimation Pond from DCPUD for the purpose of acclimating coho and spring Chinook salmon. Continued releases of spring Chinook in the Chewuch are an important part of salmon recovery in the Methow Basin. Additional details can be found in Attachment 1 (Chewuch Acclimation Plan). This SOA is contingent upon approval of an SOA from the Wells HCP HC allowing the use of the facility.

Chewuch Acclimation Plan

9 October 2013

1.0 Background

1.1 YN's Expanded Acclimation Project

YN's Expanded Acclimation Project (Project) is based on the premise that acclimating salmon and steelhead in a manner that mimics natural systems can increase the effectiveness of integrated (conservation) hatchery programs and can be used to improve the Viable Salmonid Population (VSP) status of ESA listed spring Chinook and steelhead.

The Columbia River Basin Fish Accords (MOA) recognize that hatchery actions can provide important benefits to ESA listed species and to the Tribes, supporting treaty fishing rights. This Project seeks to improve the efficacy of current supplementation programs by providing additional short-term acclimation sites with the purpose of improving the spawning distribution of adult returns and/or homing fidelity, which may contribute to improved productivity and survival.

The concept of acclimating salmon smolts in 'natural' ponds has been thoroughly tested over the last decade as part of YN's coho restoration project in the Wenatchee and Methow Rivers. The coho restoration project has demonstrated both high survival rates (juvenile and adults) as well as adult returns with SARs comparable or higher than established supplementation programs in the Upper Columbia (YN 2010). More recently YN has demonstrated that the technique of short term acclimation and co-mingling species is a viable method of acclimating smolts (Kamphaus 2011). However adult return data (SARs, etc.) from the comingled releases are still being collected and are not yet available.

Beginning in 2014, as a result of the HCP No-Net-Impact (NNI) recalculation, smolt release numbers from most conservation hatchery programs in the Methow and Wenatchee basins will be significantly reduced. Because of this reduction, we believe it is crucially important that each program be operated in a manner which maximizes efficacy of the supplementation effort.

1.2 Chewuch Acclimation Pond

The Chewuch Acclimation Pond (Chewuch AP) is owned by Douglas County PUD and has been operated by the Washington Department of Fish and Wildlife (WDFW) since 1994 (Brood Year 1992). In 2014, recalculated hatchery mitigation objectives for DCPUD, CCPUD and GCPUD will take effect. Recalculated values have significantly reduced the number of spring Chinook

reared for conservation purposes and as a result, 2014 will mark the first year that no spring Chinook will be released from the Chewuch AP.

YN believes that continued releases in the Chewuch are an important part of salmon recovery in the Methow Basin. YN is seeking to lease the facility from DCPUD for the acclimation of coho salmon (Coho Reintroduction Project) and spring Chinook (Expanded Acclimation Project). This lease would begin in 2015.

2.0 Chewuch Acclimation Plan

YN proposes to acclimate approximately 60,516 spring Chinook in the Chewuch AP beginning in 2015. These fish would represent CCPUD's Methow Spring Chinook production.

2.1 Fish Transportation Procedures

Spring Chinook pre-smolts would be transported in March (by WDFW tanker truck) from the Carlton over-winter site to the Chewuch AP for final acclimation. Current fish-transport procedures include crowding and loading into distribution trucks via a fish pump. Water will be tempered as appropriate. Fish are tempered to within 3°C of the receiving water prior to release into the ponds. Loading densities may range from 0.3 to 0.5 pounds of fish per gallon of water.

2.2 Acclimation Procedures

Density Criteria

The following table represents current density criteria for HCP spring Chinook rearing and acclimation. The HCP Hatchery Committee may adjust criteria as necessary

Table 3. Density criteria for spring Chinook.

Acclimation Criteria	ELISA≤0.119 ^a	ELISA≥0.12
Density Index (lbs/cf-in)	0.10	0.06
Flow Index (lbs/gpm-in)	1.00	0.60

^aThe 0.119 threshold was developed jointly by the USFWS and WDFW. Fish with an ELISA>0.19 would be culled.

In 2015, only Chinook would be present in- pond with a density index well below the limits described in Table 1. In 2016, the pond may be shared with coho smolts but density criteria described above would not be exceeded (Table 1).

Co-acclimation with Coho Salmon

Beginning in 2016, it is likely that spring Chinook pre-smolts could be co-acclimated alongside coho salmon pre-smolts in the Chewuch AP. Numbers of coho salmon acclimated would depend on the densities chosen for any given year (Table 1) and would likely be between 66,000 to 151,000 coho pre-smolts. Coho could be co-mingled with, or separated from Chinook with a barrier net depending upon similarities in fish size at transfer.

Fish Condition, Growth, and Health Monitoring

A pre-transfer fish health examination will be conducted by WDFW fish health specialists. Once in the pond, fish will be monitored daily by staff for signs of disease symptoms (lethargic behavior, skin coloration, visible lesions, caudal fungus, etc.) through observation of feeding behavior and monitoring of daily mortality trends. Additionally staff will collect data from a random sample of approximately 100 fish (of each species when applicable) on a weekly basis. Weekly sampling will include a general assessment of fish condition, stage of smoltification, fish length, and fish weight so that growth rates and condition factors maybe be assessed. A fish health specialist will be contacted if any disease symptoms are noted. If required, YN staff under the direction of the fish health specialist will provide treatment for disease.

Release

Spring Chinook would be released as close as possible to the agreed upon size target (15-18 fpp). Targets are subject to change at the discretion of the HCP Hatchery Committees. Spring Chinook will be volitionally released from the acclimation site into the Chewuch River (RKM 12.9) in mid-to-late April. If necessary, any remaining fish will be force released by May 1st.

3.0 Adult Return Rates and Adult Management

Historic adult return rates from the Chewuch Pond can be found in Table 2 below.

Table 4. Brood year, number of smolts released, adult returns, and SAR (%) from the Chewuch Acclimation Pond 1992-2010 (data source: Snow et al. 2012).

Brood Year	Smolt Released	Adult Returns	SAR (%)
1992	40881	39	0.001
1993	284165	116	0.0004
1994	11854	2	0.0002
1996	91,672	37	0.0004
1997	132,759	295	0.0022
2001	261,284	738	0.0028
2002	254,238	699	0.0027
2003	127,614	61	0.0005
2004	204,906	194	0.0009
2005	232,811	308	0.0013

Mean 164,218 289 0.0012	Mean	164.218	289	0.0012
-------------------------------	------	---------	-----	--------

Based on the minimum, mean, and maximum SARs (%) from previous releases, we would expect an average of 73 adults to return to the Chewuch River from a release of 60,516 smolts (Table 3).

Table 5. Anticipated number of returning spring Chinook adults from a release size of 60,516 at the Chewuch Acclimation Pond.

Target Number of Smolts	Anticipated Number of Adults Returned			
rarget Number of Smorts	Maximum SAR	Mean SAR	Minimum SAR	
Chewuch (60,516)	169 (0.28%)	73 (0.12%)	12 (0.02%)	

The historic SARs for hatchery fish (Table 2) along with historic estimates of natural origin spawners in the Chewuch can be used to provide a retrospective analysis of what PNI would have been had 60,516 had been released annually and SARs remained the same. This retrospective analysis provides insight into what PNI values could be in the future (Table 4). Based on this analysis, it is unlikely that adult management will be needed to achieve a PNI of 0.67 in the Chewuch River. Additionally, pHOS in the retrospective analysis averages 0.25 (Table 4). Should future SAR rates exceed historic SARs and adult management becomes advisable in the future, uniquely marked hatchery fish (PIT tag, body tag, etc) could be removed at Rocky Reach Dam Trap , Wells Dam, or another location as determined by the Co-managers.

Table 6. Forecast of adult returns and PNI using a retrospective analysis of SARs and NOR spawning escapement.

Return Year ^a	Chewuch NOR	Hatchery SAR ^b	Hypothetical Hypothetical Proportion of Run		PNI (pNOB	PNI (pNOB	PNI (pNOB = 0.25)	
	spawning Escapement		Return	Hatchery	Natural	= 1)	=0.5)	
1997	123	0.0004	24	0.16	0.84	0.86	0.75	0.60
2000	83	0.0004	24	0.23	0.77	0.82	0.69	0.53
2001	732	0.0022	133	0.15	0.85	0.87	0.76	0.62
2005	289	0.0028	169	0.37	0.63	0.73	0.57	0.40
2006	378	0.0027	163	0.30	0.70	0.70	0.62	0.45
2007	203	0.0005	30	0.13	0.87	0.89	0.79	0.66
2008	86	0.0009	54	0.39	0.61	0.72	0.56	0.39
2009	271	0.0013	79	0.22	0.78	0.82	0.69	0.53
Mean	271		86	0.25	0.75	0.75	0.68	0.52

a. Years not included in this analysis either had no NOR spawners data (1996, 1998) or had no Chewuch hatchery release SAR data (BY 1995, 1998, 1999, 2000).

b. For the purposes of this exercise hatchery SARs were matched with return year NORs based on a 4-year age class return

4.0 Monitoring and Evaluation

With the exception of fish condition and growth sampling conducted in-pond, Chelan PUD will be responsible for all M&E associated with the proposed release of spring Chinook from their mitigation program. M&E objectives and metrics applicable to this release can be found in the Monitoring and Evaluation Plan for PUD Hatchery Programs: 2013 Update.

Appendix C

Wells HCP HC Chewuch Acclimation Facility SOA

Wells HCP Hatchery Committee Statement of Agreement

Chewuch Acclimation Pond Use

November 20, 2013

Statement

The Wells HCP Hatchery Committee agree to change the use of the Chewuch Acclimation Pond to allow YN to acclimate Chelan PUD's Methow spring Chinook mitigation obligation (60,516 smolts) as part of YN's Salmon and Steelhead Acclimation Project beginning with the 2015 release. The acclimation pond would be used annually between March and May. Starting in 2016 spring Chinook may be coacclimated with coho salmon pre-smolts. Annual reports and monthly updates will be provided to the HCP HC.

Background

YN's Expanded Acclimation Project is based on the premise that acclimating and releasing salmon and steelhead smolts in select locations can increase the effectiveness of integrated (conservation) programs. YN has reached a lease agreement for the use of the Chewuch Acclimation Pond from DCPUD for the purpose of acclimating coho and spring Chinook salmon. Continued releases of spring Chinook in the Chewuch are an important part of salmon recovery in the Methow Basin. Additional details can be found in Attachment 1 (Chewuch Acclimation Plan). This SOA fulfills the contingences identified in the Final Chewuch Acclimation SOA agreed to by the Rock Island and Rocky Reach HCP Hatchery Committee on Novemer 20 2013.

Appendix D

Proposed Powerline Site Design; Photos



Upper White Pine source water; Powerline Acclimation Site





Powerline Acclimation Site (1st- surface water source; 2nd- proposed pond location)



Proposed Acclimation Site Plan; Powerline Acclimation Site

Appendix E

Land Use Agreement for Powerline Access/Construction



Department of Energy Bonneville Power Administration PO Box 3621 Portland, OR 97208-3621

November 14, 2013

In reply to: TERR-3

DDA G N AAAA

BPA Case No. 20130431

Tract No. FC-S-68-A-171; FC-S-68-A-171R1 Line Name: Chicf Joseph - Monroe No. 1; Grand Coulee - Snohomish No. 1 & 2; Chief Joseph - Snohomish No. 3 & 4 ADNO# 8408; 8410; 8412; Structure # 67/6 - 68/1

Mr. Harry Smiskin Chairman, Yakama Tribal Council Yakama Nation PO Box 151 Toppenish, WA 98948

LAND USE AGREEMENT

Bonneville Power Administration (BPA) hereby agrees to your use of BPA's easement area for construction/installation, use, and maintenance of a136' x 54' salmon acclimation pond with a chain link fence and walk through gate.

The location of your use is partially within the Government Lot 2 of Section 5, Township 26 North, Range 16 East, WM Meridian, Chelan County, State of WA, as shown on the attached segment of BPA Drawing No. 149068, marked as Exhibit A, and applicant drawing marked as Exhibit B.

You shall not make any changes or additions to your use of the right-of-way without BPA's review and written approval. Any other uses and utilities on the right-of-way must be applied for separately.

Please note that BPA is not the owner of this property. If you are not the owner, you must obtain the owner(s) permission to use this property. There may also be other uses of the property that might be located within the same area as your project. This agreement is subject to those other rights.

This agreement is entered into with the express understanding that it is not assignable or transferable to other parties without the prior written consent of BPA. This agreement is revocable at will by BPA and does not modify, change, or otherwise alter the rights BPA acquired by Deed. BPA may terminate this agreement upon 30 days written notice.

The subject use of this casement area has been determined not to be a hazard to, or an interference with, BPA's present use of this easement for electric transmission line purposes. Accordingly, there is no present objection to such use. However, if BPA should determine at any time, that your use has become a hazard to the presently installed electrical facilities of BPA, or any facilities added or constructed in the future, or if such use should interfere with the inspection, maintenance, or repair of the same, or with the access along such easement, you will be required to stop your use or remove such hazard or interference from the right-of-way at no expense to BPA.

BY ACCEPTING THIS LAND USE AGREEMENT YOU ARE AGREEING TO THE FOLLOWING CONDITIONS

- 1. Inform BPA 10 days prior to the start of construction.
- The construction/installation of your approved use must be completed by December 31, 2016. If you have not completed your project by the above date, you must inform BPA five working days in advance to receive an extension.
- Maintain a minimum distance of at least 20 feet between your construction equipment and the transmission line conductors (wires).
- Water areas that are less than 20 acres shall maintain a minimum vertical clearance of 31 feet to the transmission line conductors (wires).
- Maintain a minimum distance of at least 50 feet between your acclimation pond and the transmission line structures.
- Electrostatically non-conductive (ENC) fencing or fiberglass security fencing should be installed in the chain link fence every 50 feet in order to prevent conductivity. The ENC fencing or fiberglass security fencing panels should be a minimum of 10 feet in width.
- 7. To ensure safety of workers and uninterrupted operation of transmission lines, applicant will employ a BPA approved safety watcher during construction activities occurring 25 feet or less under the conductors (wires) or lifting of equipment that may come in contact with the conductors (wires). Please contact BPA for a current list of BPA approved Safety Watchers.
- Equipment, machinery, and vehicles traveling on BPA's right-of-way shall come no closer than 25 feet to any BPA structure or guy anchor ground attachment point.

2

Case No. 20130431 Tract No. FC-S-68-A-171; FC-S-68-A-171R1

- No storage of flammable materials or refueling of vehicles or equipment on BPA property.
- 10. No grade changes to facilitate construction or disposal of overburden shall be allowed. Any damage to BPA property resulting from the proposed right-of-way use shall be repaired at the applicant's expense.
- Access to BPA transmission line system by BPA and/or its contractors shall not be obstructed at any time.
- Nuisance shocks may occur within the right-of-way. Grounding metal objects helps to reduce the level of shock.

IN ADDITION, THE FOLLOWING IS BROUGHT TO YOUR ATTENTION

You agree to assume risk of loss, damage, or injury which may result from your use of the easement area, except for such loss, damage, or injury for which BPA may be responsible under the provisions of the Federal Tort Claims Act, 62 Stat. 982, as amended. It is understood that any damage to BPA's property caused by or resulting from your use of the easement area may be repaired by BPA, and the actual cost of such repair shall be charged against and be paid by you.

Construction/installation, use, and maintenance of the salmon acclimation pond shall be at no cost to BPA.

BPA seeks your help maintaining the integrity of the electrical transmission system. Please report any Vandalism or Theft to the BPA Crime Witness program at 1-800-437-2744. Cash rewards of up to \$25,000 will be paid should information lead to the arrest and conviction of persons committing a crime.

BPA shall not be liable for damage to your property, facilities, or injury to persons that might occur during maintenance, reconstruction, or future construction of BPA facilities as a result of your facilities being within the right-of-way.

If you have any questions or concerns, please notify this BPA Realty Office. You may direct any communication to Bonneville Power Administration, Real Estate Field Services (TERR-3) PO Box 3621, Portland, OR 97208-3621, or telephone Miroslava Rivera at 1-800-836-6619 or directly at 503-230-5611.

A copy of this agreement shall be physically located at the project during construction activities.

3

Case No. 20130431 Tract No. FC-S-68-A-171; FC-S-68-A-171R1

THIS LAND USE AGREEMENT BECOMES EFFECTIVE UPON THE SIGNATURE OF ALL PARTIES.

I HAVE READ, UNDERSTAND, AND CONCUR WITH THE TERMS OF THIS AGREEMENT:

Mr. Harry Smiskin

Chairman, Yakama Tribal Council

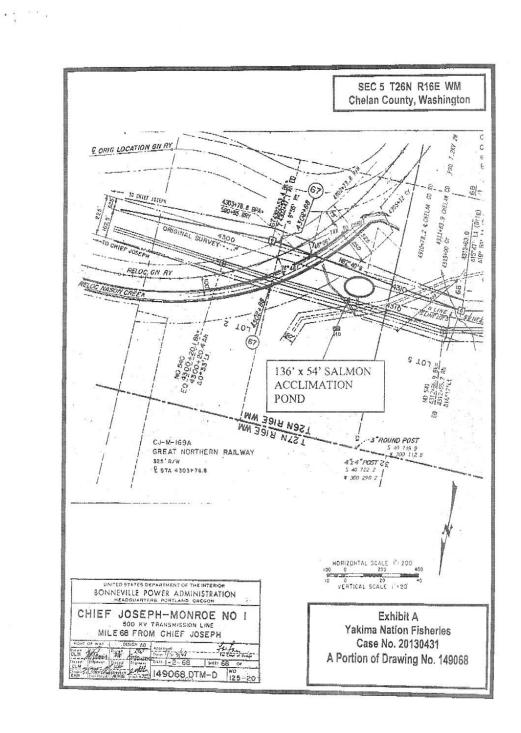
THIS AGREEMENT IS HEREBY AUTHORIZED BY BONNEVILLE POWER

Miroslava Rivera

ADMINISTRATION:

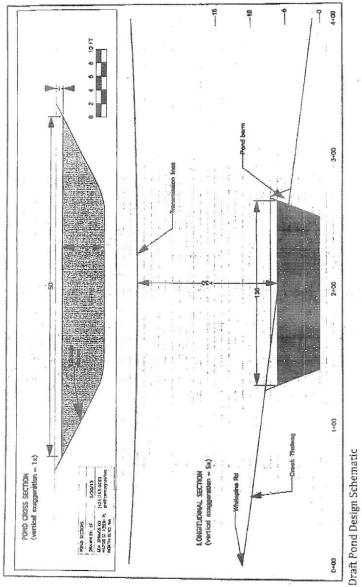
Realty Specialist

Case No. 20130431 Tract No. FC-S-68-A-171; FC-S-68-A-171R1



. . .





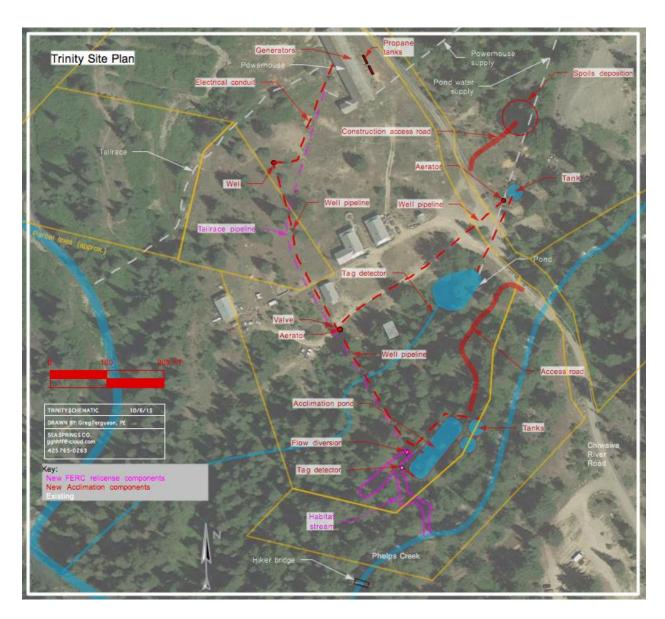
Appendix F

Proposed Trinity Site Design; Photos





Existing pond located at the Trinity Site (2^{nd} picture arrow showing outlet).



Proposed Site Design for spring Chinook & coho production at Trinity Acclimation Site

Appendix G

Wells/Rocky Reach HCP HC

Goat Wall Acclimation SOA

Wells and Rocky Reach HCP Hatchery Committees Statement of Agreement

Goat Wall Acclimation Plan

March 4, 2015

Statement

The Wells and Rocky Reach Hatchery Committees agree to acclimate 25,000 Methow spring Chinook at the Goat Wall Acclimation Site as part of Yakama Nation's Upper Columbia Spring Chinook and Steelhead Acclimation Project's (BPA Project# 2009-00-001) beginning with the 2016 release (BY2014) Goat Wall, as described in the Upper Methow Spring Chinook Acclimation Proposal (March 04, 2015). The smolts would be short-term acclimated annually between March and May. Releases will continue through 2020, contingent upon HC annual review and concurrence of acceptable juvenile survival and/or concurrence of acceptable remediation actions to address unacceptable juvenile survival. Annual reports and monthly updates will be provided to the HCP HC.

Background

Yakama Nation's Upper Columbia Spring Chinook and Steelhead Acclimation Project is based on the premise that acclimating and releasing salmon and steelhead smolts in select locations can increase the effectiveness of integrated (conservation) programs Additional details can be found in Attachment 1 (Upper Methow Spring Chinook Acclimation Proposal). This SOA is also contingent upon approval of a similar SOA from the PRCC HSC.

Appendix H

PRCC HSC-Goat Wall Acclimation SOA

SOA 2015-01

PRCC Hatchery Sub-Commitee Statement of Agreement

Goat Wall Acclimation Plan

Submitted to PRCC Hatchery Subcommittee: March 5, 2015
Approved by PRCC Hatchery Subcommittee: March 11, 2015

Statement

The Priest Rapids Coordinating Committee Hatchery Sub Committee (HSC) agrees to acclimate 25,000 Methow spring Chinook at the Goat Wall Acclimation Site as part of YN's Upper Columbia Spring Chinook and Steelhead Acclimation Project (BPA Project# 2009-00-001) beginning with the 2016 release (BY2014) at Goat Wall. The smolts would be short-term acclimated annually between March and May. Releases will continue through 2020, contingent upon HSC annual review and concurrence of acceptable juvenile survival and/or concurrence of acceptable remediation actions to address unacceptable juvenile survival. Annual reports and monthly updates will be provided to the HSC.

Background

YN's Upper Columbia Spring Chinook and Steelhead Acclimation Project is based on the premise that acclimating and releasing salmon and steelhead smolts in select locations can increase the effectiveness of integrated (conservation) programs. Additional details can be found in Attachment 1 (Upper Methow Spring Chinook Acclimation Proposal). This SOA is also contingent upon approval of a similar SOA from the HCP-HC.