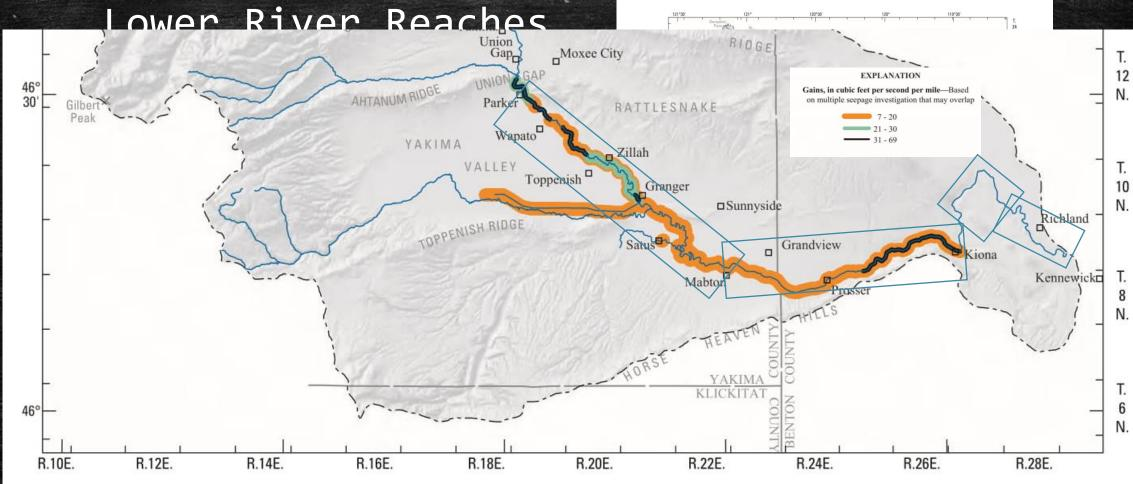
Wapato Reach and Lower Yakima River


Changes in form or process over time

Joel Freudenthal Yakima County Water Resources June 13, 2018

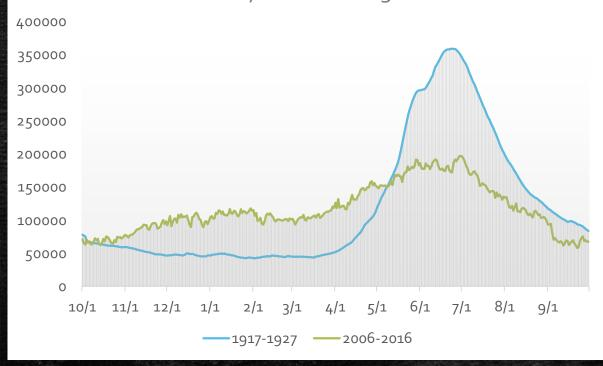
Description of River-Aquifer Exchanges by Data Category 27



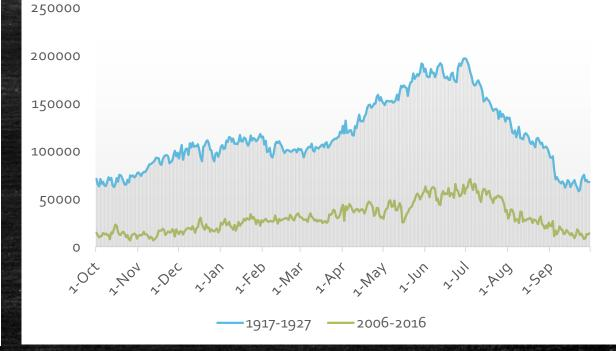
Prosser, Benton, Richland Reaches



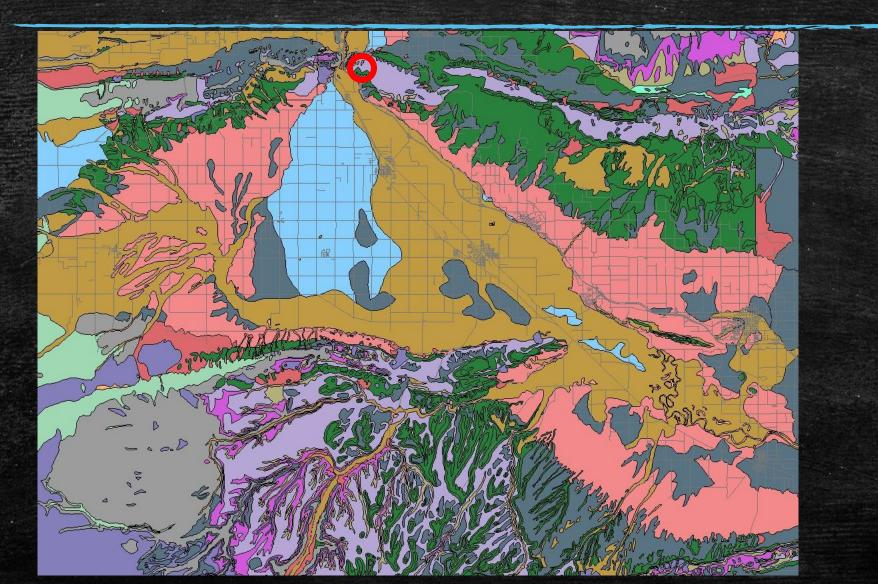
Columbia River at Priest Rapids Daily Flow Average



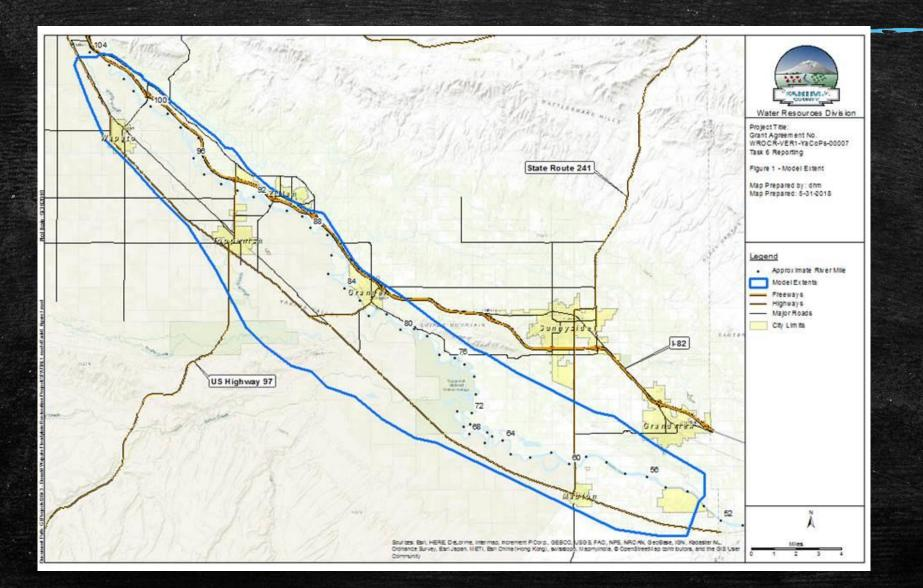
Columbia River at Priest Rapids Daily Flow Standard Deviation

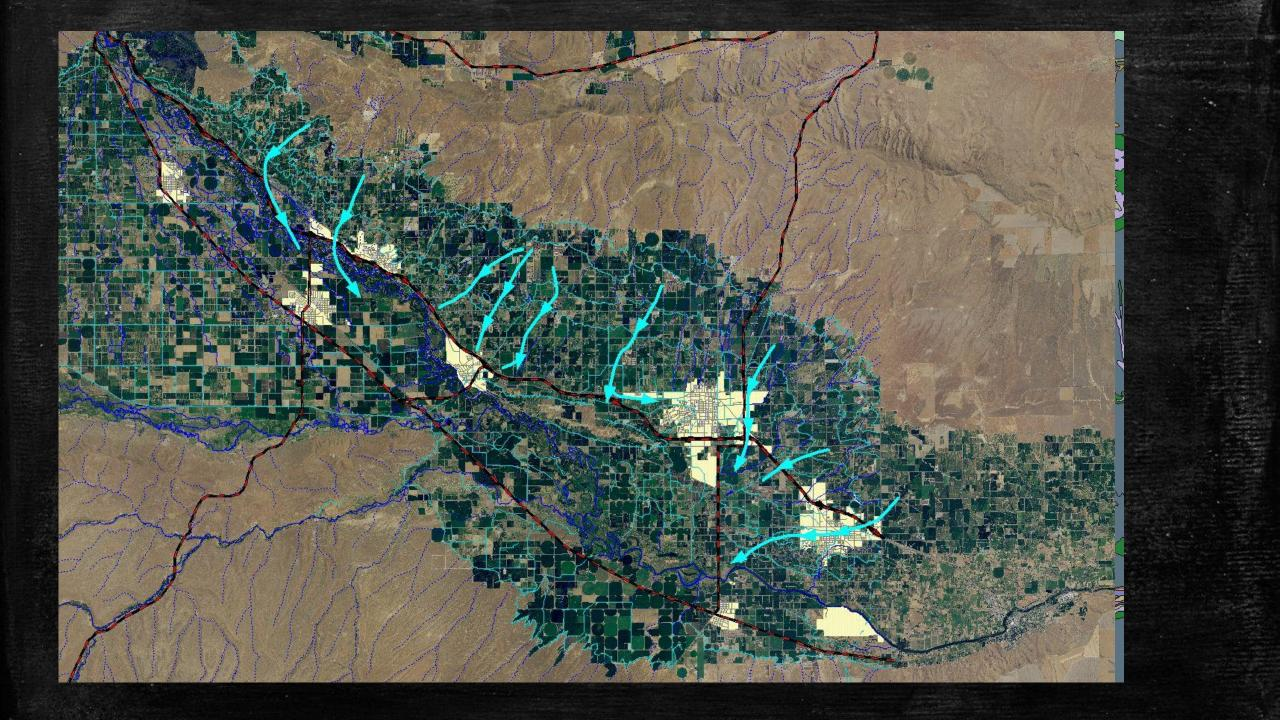


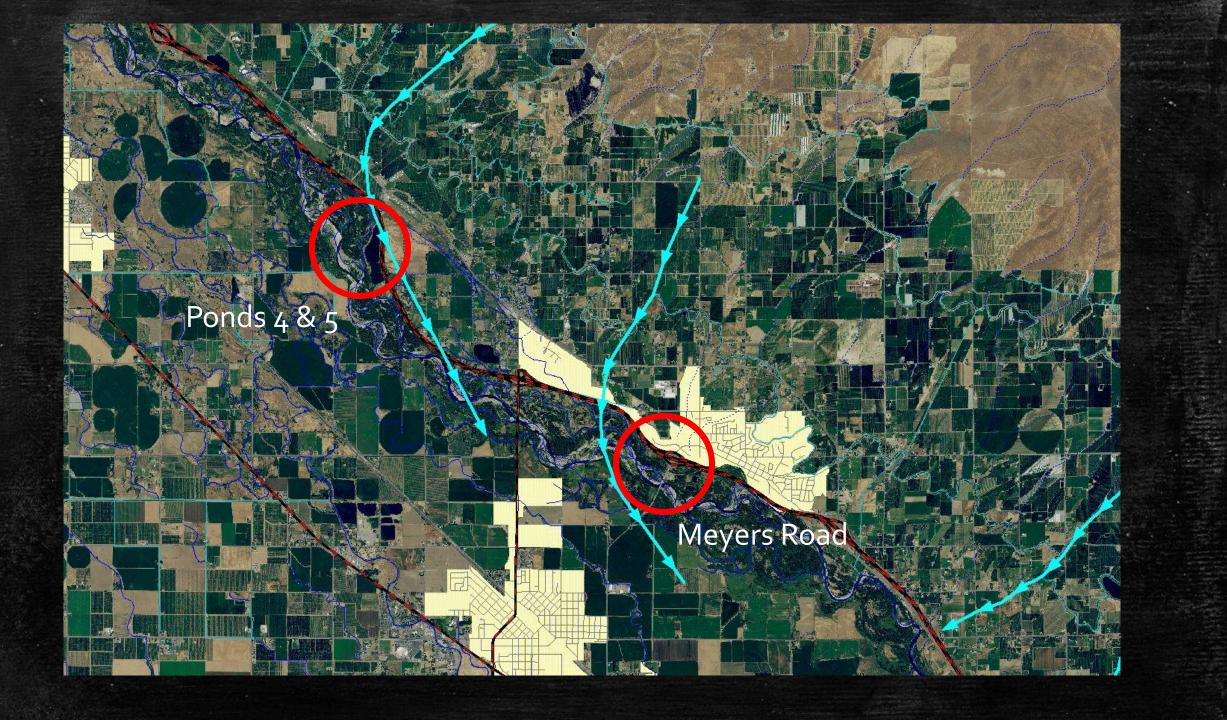
Wapato Reach



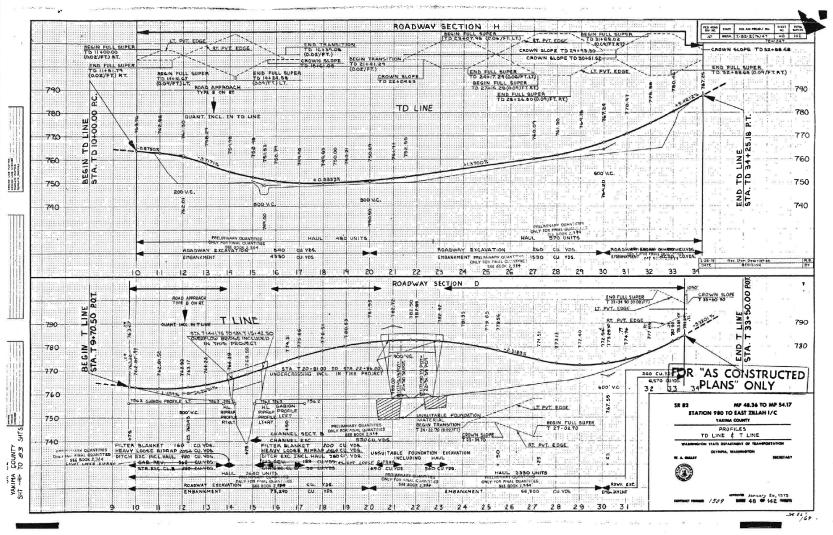
Rattlesnake Ridge Landslide















The End

Or Just the beginning?