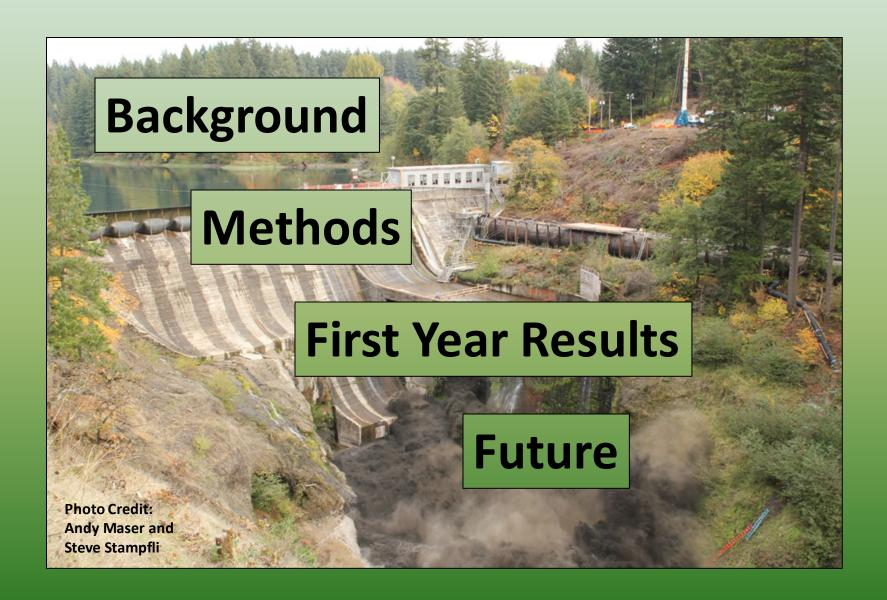


Fish Field of Dreams: If You Blow It Up, Will They Come? Juvenile Salmonid Monitoring in the White Salmon River Following Dam Removal

Ian G. Jezorek and Jill M. Hardiman

U.S. Geological Survey, Western Fisheries Research Center, Columbia River Research Laboratory, Cook, WA







Funded by:

Mid-Columbia Fisheries Enhancement Group




with a grant from WA State Salmon Recovery Funding Board



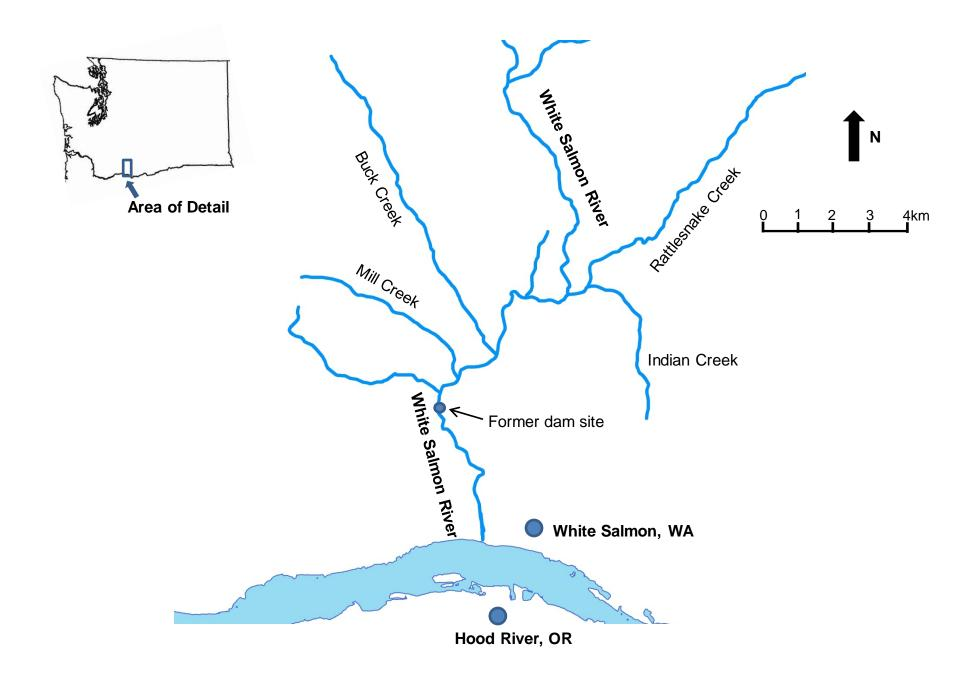
White Salmon River monitoring collaborators:











Background

- The White Salmon River likely supported steelhead, spring and fall Chinook salmon, coho salmon, chum salmon, coastal cutthroat trout, bull trout.
- ➤ Condit Dam 125 feet high. Blocked upstream fish passage for nearly 100 years.
- ➤ Breached in 2011 and completely removed in 2012, opened up to 50 km of steelhead habitat.
- ➤ Prior to dam removal, a multi-agency workgroup agreed to a natural recolonization strategy.
- Five year monitoring period and recolonization would be evaluated.

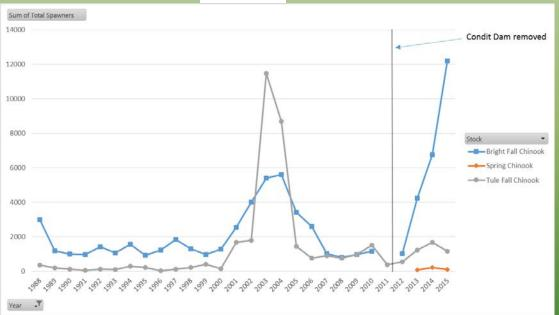



Steelhead spawning surveys - tributaries


Chinook spawning surveys - mainstem

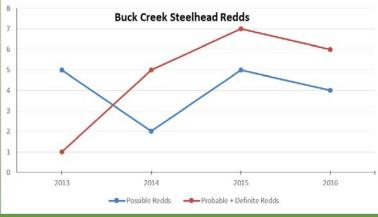


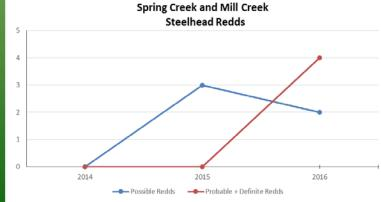














Goals

- > Assess species composition and smolt abundance at a site in the lower mainstem river.
- > Assess distribution, species composition, and abundance in tributaries.
- Document life history traits via Passive Integrated Transponder (PIT) tags.
- Collect genetics samples to investigate parental/stock origin of colonizing fish.





Sampling Methods



Operated a rotary screw trap at rkm 2.3 to assess smolt production.

Species, life stage, PIT tagged juvenile salmonids (mark-recapture), collected genetics samples

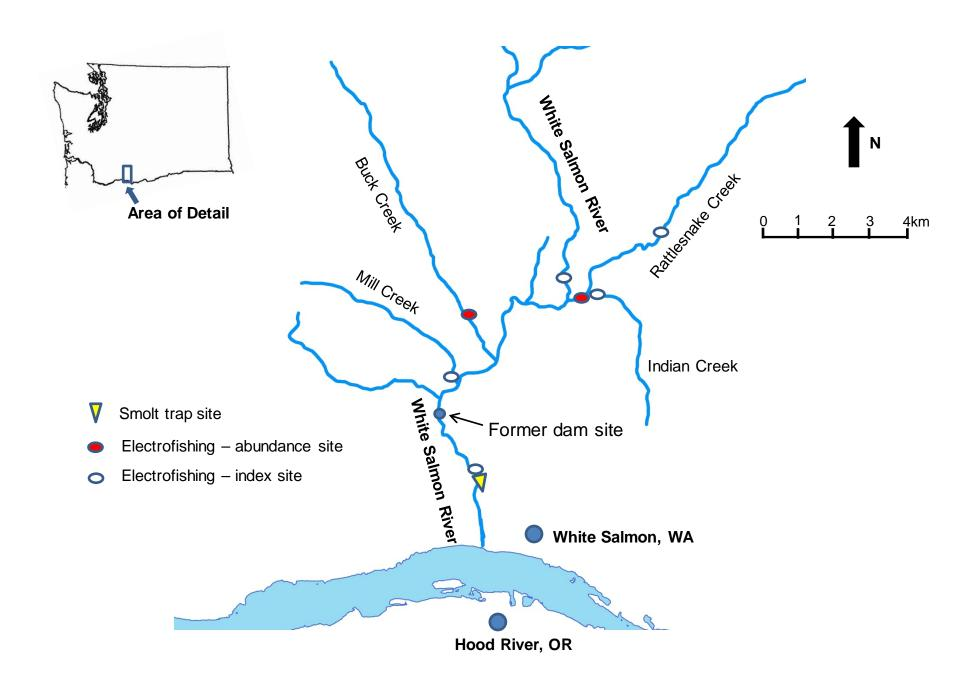
Electrofishing surveys in tributaries and mainstem for distribution and species composition.

Abundance estimates in sections of two tributaries .

PIT tagged juvenile salmonids (mark-recapture)







Preliminary Findings from 2016 Smolt Trapping

3/24/16 through 5/30/16

- Steelhead smolts, parr, and fry captured.
 Smolt estimate about 3,800
- Coho smolts and fry captured.
 Smolt estimate about 1,100
- Chinook (4 fry)
- Genetic samples collected
- PIT-tagged steelhead and coho detected at Bonneville





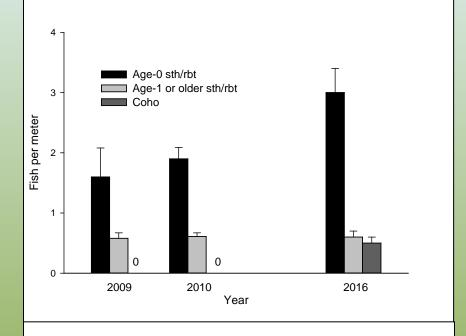
Preliminary Findings from 2016 Electrofishing Surveys

	Start point distance from Length of			Present (P), Absent (A)			
Site	Date	mouth (km)	survey (km)	Sth/Rbt	Coho	Chinook	Cutthroat
White Salmon	Aug. 2	2.3	0.25	Р	Р	Α	А
Mill Creek	Aug. 8	0.5	0.10	Р	Р	А	P
Buck Creek	July 28 & 29*	2.0	0.20	Р	Р	А	А
Rattlesnake Creek	July 26 & 27*	0.3	0.20	Р	А	Α	Р
Indian Creek	27-Jul	0.0	0.06	Р	Α	А	Α
Rattlesnake Creek	Sept. 1	3.4	0.20	Р	Α	А	А
White Salmon	Aug. 3	12.6	0.15	Р	А	А	Α

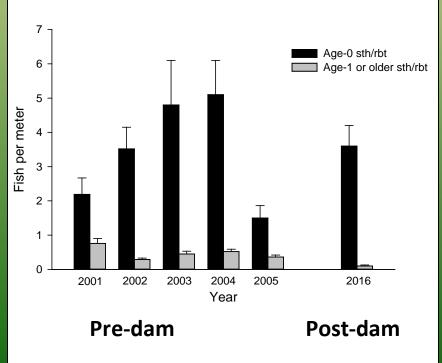


Electrofishing Abundance Sites

Buck Creek



Rattlesnake Creek





What we know

- Spawning upstream of former dam site.
 - Steelhead, Chinook salmon, and coho salmon
- Smolt production by steelhead and coho (1 year of data)
- Distribution of juveniles.
- Post-dam juvenile abundance estimates in two tributaries. (1 year of data)

What we don't know, but are working toward

- Smolt / juvenile abundance trends, spawner smolt recruit relationships.
- Chinook smolts from upstream of screw trap / dam site.
- Fine scale distribution of juveniles life history expressions.
- Parental origin.

Future Monitoring?

- Continue juvenile and adult monitoring for trends.
- Continue PIT tagging, follow tagged fish.
- Analyze genetic samples for stock / parentage.
- Continue multi-agency coordination and cooperation.









